

CLIENT: LONDON UNDERGROUND LIMITED

CONTRACT REF: TLL 7917

NORTHERN LINE EXTENSION

MAIN WORKS CONTRACT

Battersea Passive Air Quality Monitoring – Four weekly report



| Prepared by | Checked by | Approved by | Date | Rev |
|-------------------|--------------|----------------|------------|------|
| Alexander Trotman | Richard Lane | Chris McCollin | 30/06/2017 | 44.0 |
| A | Richard Love | MIL | | |

Battersea Passive Air Quality Monitoring

Northern Line Extension Main Works Contract

Issue and Revision Control

Distribution and revision control is managed through the Electronic Document Management System - Asite, with the latest revision displayed.

This document is uncontrolled when printed.

| Revision History | | | | |
|------------------|------------------------------|--|----------------|--|
| Rev No | I liato Silmmary of Lhange | | Section Number | |
| | | | | |

Battersea Passive Air Quality Monitoring

Northern Line Extension Main Works Contract

CONTENTS

| 1 | Introduction | | 4 |
|-------|---|---|----|
| 2 | The site and its surroundings | | 5 |
| 3 | Relevant guidance | | 6 |
| 3.1 | GLA and London Councils | | 6 |
| 3.2 | Environment Agency: Technical Guidance Note M17 | | 6 |
| 3.3 | British Standard 6069-2:1994 | | 7 |
| 4 | Air quality monitoring | | 8 |
| 4.1 | Air Quality Programme | | 8 |
| 4.1.1 | Monitoring Method | 8 | |
| 4.1.2 | Passive Monitoring Techniques | 8 | |
| 4.1.3 | Meteorological Data | 8 | |
| 5 | Results | | 10 |
| 5.1 | Dust Deposition (Glass Slides) | | 10 |
| 6 | Conclusion | | 11 |
| Appe | ndix I – Site Map | | 12 |
| Appe | ndix II - Monitoring Locations | | 13 |

Battersea Passive Air Quality Monitoring

Northern Line Extension Main Works Contract

1 INTRODUCTION

Ferrovial Laing O'Rourke (FLO) is currently undertaking works in the Battersea Power Station area as part of the London Underground Extension of the Northern Line (NLE) running from Kennington to Battersea (Charing Cross branch).

Temple has been appointed to undertake passive air quality monitoring on a fortnightly basis within specific areas located in the surroundings of the Battersea works site.

The objective of this air quality monitoring assessment is to investigate the likelihood of dust soiling effects at sensitive receptor locations surrounding the Battersea site. The locations of the monitoring positions are shown in **Appendix I**.

This report presents the details of the assessment method used, the results of the air quality monitoring undertaken and also includes conclusions in light of these results.

Battersea Passive Air Quality Monitoring

Northern Line Extension Main Works Contract

2 THE SITE AND ITS SURROUNDINGS

This worksite is located within the southern section of the Battersea Power Station (BPS) development, adjacent to Battersea Park Road. Residential properties lie to the south of Battersea Park Road, with the River Thames directly north of the BPS development area. The Battersea Dogs and Cats Home, Network Rail railways and National Grid gas holders are located to the west of the site.

Battersea Passive Air Quality Monitoring

Northern Line Extension Main Works Contract

3 RELEVANT GUIDANCE

3.1 GLA and London Councils

In 2014, The Greater London Authority (GLA) and London Councils produced, as part of the London Plan, *The Control of Dust and Emissions during Construction and Demolition* supplementary planning guidance (SPG)¹. This guidance seeks to reduce emissions of dust from construction and demolition activities in London and identifies mitigation measures for a range of different sites. This guidance is widely referred to in assessments of construction impacts, in and outside London.

Within the SPG, Appendix 7: Air Quality Control states that a site preparation/maintenance mitigation measure for a construction site that has a medium/high risk of producing dust is to:

"Carry out regular dust soiling checks of buildings within 100 m of site boundary and cleaning to be provided if necessary".

Visual soiling checks may be appropriate for sites with a small risk of dust effects; however, as visual assessments can be subjective, dust slides may provide a more quantifiable method.

3.2 Environment Agency: Technical Guidance Note M17

This technical guidance note², published in July 2013, provides guidance to Environment Agency staff, monitoring contractors, industry and other parties involved with monitoring particulate matter in ambient air. Section 3 of the guidance identifies that the effects of deposited dust (or *dustfall*) can be divided into:

- "a) The effects of the bulk property of the dust, irrespective of its composition, to cause nuisance by its sheer prevalence or its capacity to soil surfaces (e.g. a car, window sill, laundry, buildings, etc)...
- b) The effects of the deposited dust resulting from the toxic or corrosive nature of the elements (e.g. metals) and compounds from which it is composed. This may lead to impacts on soils and vegetation and also (though ingestion of these) add to people's total exposure to the substances on top of what they receive from inhalation of the PM₁₀ fraction."

The level of dustfall can also be indicative of the level of suspended particulates in the air (including inhalable PM_{10}).

Section 4.2.3 of the document states that:

"For monitoring dust deposition or dust soiling rates:

- i. a minimum of two sites (upwind and downwind of the site, in relation to the prevailing wind) should be established;
- ii. it is useful (where applicable) to co-locate dust deposition gauges with PM analysers;
- iii. it is useful to establish additional sites around the site to cover other wind directions and along a downwind transect."

Section 5.4.2 of the guidance note gives a guideline limit for soiling rates of dustfall, sampled by glass slides. The soiling rate is likely to cause complaints if it is greater than approximately 25 soiling units (SU) per week. A soiling unit is defined as a decrease in the reflectance value or 'gloss' of a soiled glass slide when compared with that of a clean glass slide.

¹ Greater London Authority (2014), The Control of Dust and Emissions during Construction and Demolition: Supplementary Planning Guidance.

² Environment Agency (2013), Technical Guidance Note (Monitoring) M17: Monitoring Particulate Matter in Ambient Air around Waste Facilities. Version 2.

Battersea Passive Air Quality Monitoring

Northern Line Extension Main Works Contract

Dust emissions can arise from a number of sources. Construction activities need to be considered alongside emissions from associated road vehicles and on-site machinery, including that classed as non-road mobile machinery (NRMM).

3.3 British Standard 6069-2:1994

British Standard (BS) 6069: Part Two^3 describes particulate matter in the size range $1-75\,\mu m$ in diameter. Dust nuisance is the result of the perception of the soiling of surfaces by excessive rates of dust deposition. Under provisions in the Environmental Protection Act 1990, dust nuisance is defined as a statutory nuisance.

There are currently no standards or guidelines for dust nuisance in the UK, nor are formal dust deposition standards specified. This reflects the uncertainties in dust monitoring technology, and the highly subjective relationship between deposition events, surface soiling and the perception of such events as a nuisance. In law, complaints about excessive dust deposition would have to be investigated by the local authority and any complaint upheld for a statutory nuisance to occur.

However, dust deposition is generally managed by suitable on-site practices and mitigation rather than by the determination of statutory nuisance and/or prosecution or enforcement notice(s).

³ BS 6069-2:1994, ISO 4225:1994. Characterization of air quality. Glossary.

Battersea Passive Air Quality Monitoring

Northern Line Extension Main Works Contract

4 AIR QUALITY MONITORING

The objective of the passive air quality monitoring programme carried out in the Nine Elms area is to establish deposition dust soiling during the assessment period 26th May 2017 and 23rd June 2017.

4.1 Air Quality Programme

4.1.1 Monitoring Method

Temple positioned six glass slides at sensitive receptor locations surrounding the Battersea construction site. The receptor locations include residential and commercial properties around the site:

- Battersea Dogs & Cats Home;
- Battersea Park Road;
- Thessaly Street;
- · Savona Street; and
- Kirtling Street.

The passive monitoring locations are shown in Appendix II.

4.1.2 Passive Monitoring Techniques

Passive monitoring of pollutants provides a simple method of screening air quality in an area and gives a general indication of air quality conditions (including PM₁₀ levels) over a specified period.

Deposition dust is measured using glass slides positioned around the site. These are collected fortnightly and then analysed using a dust deposition meter (reflectometer) to produce a measure of soiling units (SU) per fortnight. A soiling unit is defined as a decrease in the reflectance value or 'gloss' of a soiled glass slide when compared with that of a clean glass slide, where the clean glass slide has a reflectance of 100 per cent. Each percentage loss in reflectance equates to 1 SU.

This method is used to assess the degree of dust soiling from exposure to ambient air, and is designed to replicate the behaviour of dust on outside surfaces which naturally involve dust redistribution by rainfall and wind. The technical guidance note provided by the Environment Agency² was used as guidance for the dust deposition assessment.

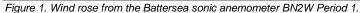
4.1.3 Meteorological Data

Table 1 shows the mean wind speed and rainfall averages measured by the weather station operating at the Battersea site (BN2W) during the sampling period.

Figures 1 and 2 show the wind rose from the BN2W sonic anemometer during the relevant period. Data was downloaded via the Sigicom integrated monitoring system.

Table 1 - Weather Conditions During Sampling Period

| SAMPLING PERIOD AVERAGE WEATHER CONDTIONS | | | |
|---|---------------------|---|--|
| Period | Rainfall / mm / day | Mean Daily Wind Speed / mph (ms ⁻¹) | |
| 26/05/2017 – 09/06/2017 | 2.42 | 2.1(0.9) | |
| 09/06/2017 – 23/06/2017 | 0.01 | 1.9(0.9) | |



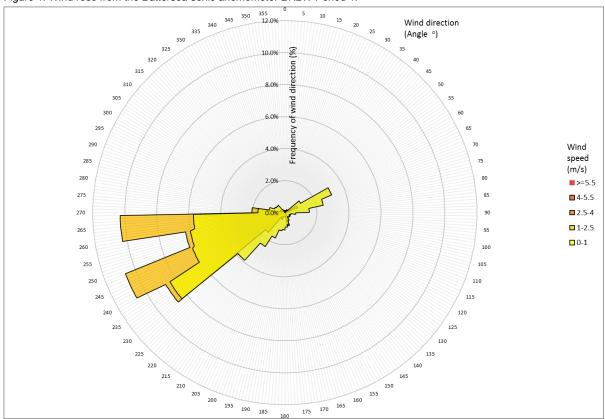
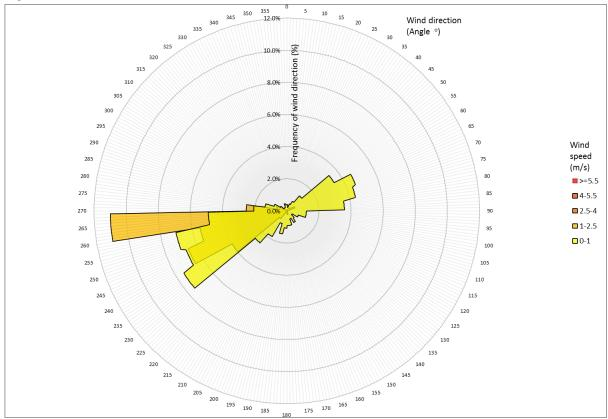


Figure 2. Wind rose from the Battersea sonic anemometer BAW3 Period 2.



5 RESULTS

5.1 Dust Deposition (Glass Slides)

Table 2 lists the measured soiling units (SU) during the first two weeks of the monitoring period for each monitoring location.

Table 2 - Results of Glass Slide Analysis.

| GLASS SLIDE RESULTS | | | |
|---------------------|--|---|----------------|
| Slide Number | Fortnightly Soiling Unit (SU) Objective | Soiling Units (SU) measured during period 26/05/17 – 09/06/17 | Nuisance (Y/N) |
| GS1 | <50 | 29.1 | N |
| GS2 | <50 | 20.4 | N |
| GS3 | <50 | 19.1 | N |
| GS4 | <50 | 26.2 | N |
| GS5 | <50 | 31.2 | N |
| GS6 | <50 | 13.6 | N |

Table 3 lists the measured soiling units (SU) during the last two weeks of the monitoring period for each monitoring location.

Table 3 – Results of Glass Slide Analysis.

| GLASS SLIDE RESULTS | | | | |
|---------------------|--|---|----------------|--|
| Slide Number | Fortnightly Soiling Unit (SU) Objective | Soiling Units (SU) measured during period 09/06/17 – 23/06/17 | Nuisance (Y/N) | |
| GS1 | <50 | 60.8 | Υ | |
| GS2 | <50 | 32.1 | N | |
| GS3 | <50 | 46.0 | N | |
| GS4 | <50 | 43.2 | N | |
| GS5 | <50 | 16.4 | N | |
| GS6 | <50 | 30.1 | N | |

Battersea Passive Air Quality Monitoring

Northern Line Extension Main Works Contract

6 CONCLUSION

Ferrovial Laing O'Rourke (FLO) is currently undertaking works in the Battersea area as part of the London Underground Extension of the Northern Line (NLE) running from Kennington to Battersea (Charing Cross branch).

Temple has been appointed to undertake passive air quality monitoring within a specific residential area located in the surroundings of the Battersea works site. Passive air quality monitoring was undertaken over two consecutive fortnightly periods in order to investigate the potential for dust nuisance at sensitive receptor locations.

The guidance criterion of 25 SU per week (i.e. 50 SU per fortnight) set out by the Environment Agency was exceeded at GS1 during the second fortnightly period. No other exceedances were recorded in the areas surrounding the Battersea site. The soiling units recorded suggest that nuisance would have been unlikely at sensitive receptors during the monitoring period, with the exception of GS1; where there was a potential for nuisance at nearby receptors during the second fortnightly period.

APPENDIX I - SITE MAP

Figure 1 – Passive monitoring locations



Battersea Passive Air Quality Monitoring

Northern Line Extension Main Works Contract

APPENDIX II - MONITORING LOCATIONS

Glass Slide 1 - GS1

Location: side wall of Battersea Dogs & Cats Home

Receptor: Battersea Dogs & Cats Home

Figure 3 – Glass Slide 1



Glass Slide 2 - GS2

Location: Railing by Battersea Park Road, 113 Receptor: residents of Battersea Park Road

Figure 4 – Glass Slide 2




Battersea Passive Air Quality Monitoring

Northern Line Extension Main Works Contract

Glass Slide 3 - GS3

Location: rear wall of Savona Street **Receptor:** residents of Savona Estate

Figure 5 – Glass Slide 3



Glass Slide 4 - GS4

Location: wall on Thessaly Road

Receptor: residents along Thessaly Road

Figure 6 – Glass Slide 4



Battersea Passive Air Quality Monitoring

Northern Line Extension Main Works Contract

Glass Slide 5 - GS5

Location: wall opposite Viridian Apartments **Receptor:** residents at Viridian Apartments

Figure 7 – Glass Slide 5



Glass Slide 6 - GS6

Location: top of post on Kirtling Street

Receptor: commercial and residential receptors on Kirtling Street

Figure 8 – Glass Slide 6

