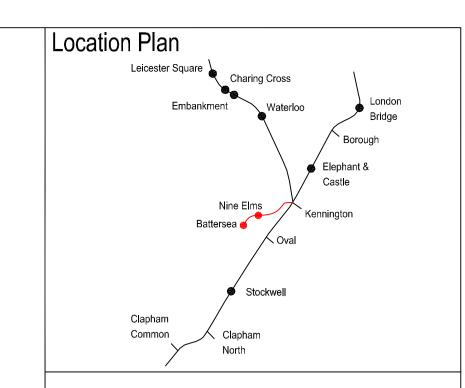




PLANNING DIRECTION DRAWING NUMBER	DRAWING/DOCUMENT NUMBER	TITLE
PLANNING DIRECTION DRAWING NUMBER 01	GRNLEB-HGL-TU-XX-DR-TUN-50200	Tunnels and Shafts Sheets Key Plan
PLANNING DIRECTION DRAWING NUMBER 02	GRNLEB-HGL-TU-XX-DR-TUN-50201	Tunnels and Shafts Location Plan Sheet 1 of 7
PLANNING DIRECTION DRAWING NUMBER 03	GRNLEB-HGL-TU-XX-DR-TUN-50202	Tunnels and Shafts Location Plan Sheet 2 of 7
PLANNING DIRECTION DRAWING NUMBER 04	GRNLEB-HGL-TU-XX-DR-TUN-50203	Tunnels and Shafts Location Plan Sheet 3 of 7
PLANNING DIRECTION DRAWING NUMBER 05	GRNLEB-HGL-TU-XX-DR-TUN-50204	Tunnels and Shafts Location Plan Sheet 4 of 7
PLANNING DIRECTION DRAWING NUMBER 06	GRNLEB-HGL-TU-XX-DR-TUN-50205	Tunnels and Shafts Location Plan Sheet 5 of 7
PLANNING DIRECTION DRAWING NUMBER 07	GRNLEB-HGL-TU-XX-DR-TUN-50206	Tunnels and Shafts Location Plan Sheet 6 of 7
PLANNING DIRECTION DRAWING NUMBER 08	GRNLEB-HGL-TU-XX-DR-TUN-50207	Tunnels and Shafts Location Plan Sheet 7 of 7
PLANNING DIRECTION DRAWING NUMBER 09	GRNLEB-HGL-TU-XX-DR-TUN-50211	Tunnels Typical Cross Sections
PLANNING DIRECTION DRAWING NUMBER 10	GRNLEB-SDA-ST-XX-DR-ARC-41501	Battersea Station - Ground Mezzanine Level
PLANNING DIRECTION DRAWING NUMBER 11	GRNLEB-SDA-ST-XX-DR-ARC-41502	Battersea Station - Ground Level - Temporary Condition
PLANNING DIRECTION DRAWING NUMBER 12	GRNLEB-SDA-ST-XX-DR-ARC-41503	Battersea Station - Lower Ground Level
PLANNING DIRECTION DRAWING NUMBER 13	GRNLEB-SDA-ST-XX-DR-ARC-41505	Battersea Station - Ticket Hall Level
PLANNING DIRECTION DRAWING NUMBER 14	GRNLEB-SDA-ST-XX-DR-ARC-41506	Battersea Station - Platform Level
PLANNING DIRECTION DRAWING NUMBER 15	GRNLEB-SDA-ST-XX-DR-ARC-41507	Battersea Station - Under Platform Level
PLANNING DIRECTION DRAWING NUMBER 16	GRNLEB-SDA-ST-XX-DR-ARC-41508	Battersea Station - Cross-Over Box - Ground Level - Temporary Condition
PLANNING DIRECTION DRAWING NUMBER 17	GRNLEB-SDA-ST-XX-DR-ARC-41509	Battersea Station - Cross-Over Box - Plant Level
PLANNING DIRECTION DRAWING NUMBER 18	GRNLEB-SDA-ST-XX-DR-ARC-41510	Battersea Station - Section AA
PLANNING DIRECTION DRAWING NUMBER 19	GRNLEB-SDA-ST-XX-DR-ARC-41511	Battersea Station - Section BB & PP
PLANNING DIRECTION DRAWING NUMBER 20	GRNLEB-SDA-ST-XX-DR-ARC-41512	Battersea Station - Section CC & DD
PLANNING DIRECTION DRAWING NUMBER 21	GRNLEB-SDA-ST-XX-DR-ARC-41513	Battersea Station - Elevations to Cores - Temporary Condition
PLANNING DIRECTION DRAWING NUMBER 22	GRNLEB-SDA-ST-XX-DR-ARC-41514	Battersea Station - Section EE & SS - Permanent Condition
PLANNING DIRECTION DRAWING NUMBER 23	GRNLEB-SDA-ST-XX-DR-ARC-41515	Battersea Station - Entrance Elevations - Temporary Condition
PLANNING DIRECTION DRAWING NUMBER 24	GRNLEB-SDA-ST-XX-DR-ARC-41516	Battersea Station - Entrance Elevations - Permanent Condition
PLANNING DIRECTION DRAWING NUMBER 25	GRNLEB-SDA-ST-XX-DR-ARC-41520	Battersea Station - Ground Level - Permanent Condition
PLANNING DIRECTION DRAWING NUMBER 26	GRNLEB-SDA-ST-XX-DR-ARC-41521	Battersea Station - Cross-Over Box - Ground Level - Permanent Condition
PLANNING DIRECTION DRAWING NUMBER 27	1453-BA-G710-P-00	Battersea Station Proposed Landscape Masterplan
PLANNING DIRECTION DRAWING NUMBER 28	GRNLEB-SDA-ST-XX-DR-ARC-42501	Nine Elms Station - Street Level
PLANNING DIRECTION DRAWING NUMBER 29	GRNLEB-SDA-ST-XX-DR-ARC-42502	Nine Elms Station - Basement 01 Level
PLANNING DIRECTION DRAWING NUMBER 30	GRNLEB-SDA-ST-XX-DR-ARC-42503	Nine Elms Station - Basement 02 Level
PLANNING DIRECTION DRAWING NUMBER 31	GRNLEB-SDA-ST-XX-DR-ARC-42504	Nine Elms Station - Basement 03 Level
PLANNING DIRECTION DRAWING NUMBER 32	GRNLEB-SDA-ST-XX-DR-ARC-42505	Nine Elms Station - Platform 04 Level
PLANNING DIRECTION DRAWING NUMBER 33	GRNLEB-SDA-ST-XX-DR-ARC-42506	Nine Elms Station - Basement 05 Level
PLANNING DIRECTION DRAWING NUMBER 34	GRNLEB-SDA-ST-XX-DR-ARC-42507	Nine Elms Station - Section AA
PLANNING DIRECTION DRAWING NUMBER 35	GRNLEB-SDA-ST-XX-DR-ARC-42509	Nine Elms Station - Section CC & EE
PLANNING DIRECTION DRAWING NUMBER 36	GRNLEB-SDA-ST-XX-DR-ARC-42513	Nine Elms Station - North Elevation
PLANNING DIRECTION DRAWING NUMBER 37	GRNLEB-SDA-ST-XX-DR-ARC-42514	Nine Elms Station - South Elevation
PLANNING DIRECTION DRAWING NUMBER 38	GRNLEB-SDA-ST-XX-DR-ARC-42515	Nine Elms Station - East and West Elevations
PLANNING DIRECTION DRAWING NUMBER 39	1453-NE-F000-E-01	Nine Elms Station - Proposed South Elevation with Illustrative OSD
PLANNING DIRECTION DRAWING NUMBER 40	1453-NE-F000-E-02	Nine Elms Station - Proposed North Elevation with Illustrative OSD
PLANNING DIRECTION DRAWING NUMBER 41	1453-NE-F000-E-03	Nine Elms Station - Proposed West and East Elevation with Illustrative OSD
PLANNING DIRECTION DRAWING NUMBER 42	1453-NE-G710-P-00	Nine Elms Station - Proposed Landscape Masterplan
PLANNING DIRECTION DRAWING NUMBER 43	1453-NE-G710-P-01	Nine Elms Station - Proposed Contextual Landscape Masterplan



02	JP	СВ	SL	10.04.13	DRAWING TITLE AMENDED.
01	JP	СВ	SL	27.03.13	FIRST DRAWN. FORMAL ISSUE.
Rev	Ву	Chkd	Арр	Date	Description

### **Transport for London**

**studiodare**ARCHITECTS



Halcrow Group Ltd.
A CH2M HILL COMPANY
Elms House, 43 Brook Green
Hammersmith, London W6 7EF
TEL: 020 3479 8000
FAX: 020 3479 8001
www.halcrow.com



Project: NORTHERN LINE EXTENSION
TO BATTERSEA
PLANNING DIRECTION DRAWINGS

INDEX OF PLANNING DIRECTION AND CONSERVATION AREA CONSENT DRAWINGS - SHEET 1 OF 2

Suitability: <b>S4</b>	FORMAL	ISSUE TO CLIENT
	ID.	04/00/0040

Drawn by: JP Date: 21/03/2013 Date: 21/03/2013 Date: 21/03/2013 Approved by: SL

Drawing Scale: NOT TO SCALE

Drawing No.:

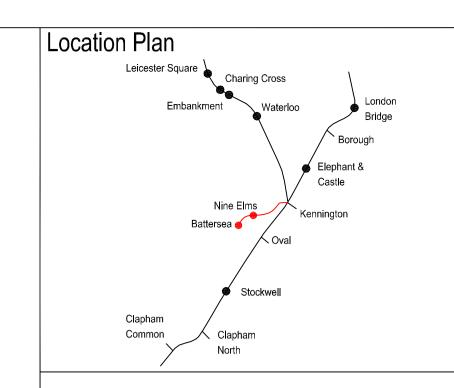
GRNLEB-HGL-TU-XX-DR-TUN-50300

Revision:

02

PLANNING DIRECTION DRAWING NUMBER	DRAWING/DOCUMENT NUMBER	TITLE
PLANNING DIRECTION DRAWING NUMBER 44	1453-KP-G710-XP-00	Kennington Park Head House & Community Centre - Existing Site Plan
PLANNING DIRECTION DRAWING NUMBER 45	1453-KP-F000-XE-01	Kennington Park Head House & Community Centre Existing Lodge Elevations
PLANNING DIRECTION DRAWING NUMBER 46	1453-KP-F000-P-00	Kennington Park Head House & Community Centre Proposed Ground Floor, Mezzanine Plan and Roof Plan
PLANNING DIRECTION DRAWING NUMBER 47	GRNLEB-SDA-ST-XX-DR-ARC-43503	Kennington Park - Basement 01 Level
PLANNING DIRECTION DRAWING NUMBER 48	GRNLEB-SDA-ST-XX-DR-ARC-43504	Kennington Park - Basement 02 Level
PLANNING DIRECTION DRAWING NUMBER 49	GRNLEB-SDA-ST-XX-DR-ARC-43505	Kennington Park - Basement 03 Level
PLANNING DIRECTION DRAWING NUMBER 50	GRNLEB-SDA-ST-XX-DR-ARC-43506	Kennington Park - Track Level
PLANNING DIRECTION DRAWING NUMBER 51	GRNLEB-SDA-ST-XX-DR-ARC-43507	Kennington Park - Sections AA, BB, CC
PLANNING DIRECTION DRAWING NUMBER 52	1453-KP-F000-E-01	Kennington Park Head House & Community Centre Proposed South Elevation
PLANNING DIRECTION DRAWING NUMBER 53	1453-KP-F000-E-02	Kennington Park Head House & Community Centre Proposed West Elevation
PLANNING DIRECTION DRAWING NUMBER 54	1453-KP-F000-E-03	Kennington Park Head House & Community Centre Proposed Elevations
PLANNING DIRECTION DRAWING NUMBER 55	1453-KP-G710-P-00	Kennington Park Head House & Community Centre Proposed Landscape Masterplan
PLANNING DIRECTION DRAWING NUMBER 56	1453-KP-G710-P-01	Kennington Park Head House & Community Centre Proposed Public Realm General Arrangement Plan
PLANNING DIRECTION DRAWING NUMBER 57	1453-KG-G710-XP-00	Kennington Green Head House - Existing Site Plan
PLANNING DIRECTION DRAWING NUMBER 58	1453-KG-F000-XE-01	Kennington Green Head House - Existing Elevations
PLANNING DIRECTION DRAWING NUMBER 59	GRNLEB-SDA-ST-XX-DR-ARC-44501	Kennington Green - First Floor Level and Roof Plan
PLANNING DIRECTION DRAWING NUMBER 60	GRNLEB-SDA-ST-XX-DR-ARC-44502	Kennington Green - Ground Level
PLANNING DIRECTION DRAWING NUMBER 61	GRNLEB-SDA-ST-XX-DR-ARC-44503	Kennington Green - Basement 01 Level
PLANNING DIRECTION DRAWING NUMBER 62	GRNLEB-SDA-ST-XX-DR-ARC-44504	Kennington Green - Basement 02 Level
PLANNING DIRECTION DRAWING NUMBER 63	GRNLEB-SDA-ST-XX-DR-ARC-44506	Kennington Green - Track Level
PLANNING DIRECTION DRAWING NUMBER 64	GRNLEB-SDA-ST-XX-DR-ARC-44507	Kennington Green - Sections AA, BB, CC
PLANNING DIRECTION DRAWING NUMBER 65	1453-KG-F000-E-01	Kennington Green Head House Proposed East Elevation
PLANNING DIRECTION DRAWING NUMBER 66	1453-KG-F000-E-02	Kennington Green Head House Proposed South Elevation
PLANNING DIRECTION DRAWING NUMBER 67	1453-KG-F000-E-03	Kennington Green Head House Proposed North and West Elevations
PLANNING DIRECTION DRAWING NUMBER 68	1453-KG-G710-P-00	Kennington Green Head House Proposed Landscape Masterplan
PLANNING DIRECTION DRAWING NUMBER 69	1453-KG-G710-P-01	Kennington Green Head House Proposed Public Realm General Arrangment Plan
PLANNING DIRECTION DRAWING NUMBER 70	GRNLEB-SDA-ST-XX-DR-ARC-45500	Kennington Station - Platform Level
PLANNING DIRECTION DRAWING NUMBER 71	1453-WT-F000-XP-00	Distillery Water Tank Existing Plan
PLANNING DIRECTION DRAWING NUMBER 72	1453-WT-F000-XE-00	Distillery Water Tank Existing West Elevation
PLANNING DIRECTION DRAWING NUMBER 73	1453-WT-F000-XE-01	Distillery Water Tank Existing North, East and South Elevations
PLANNING DIRECTION DRAWING NUMBER 74	1453-WT-F000-P-00	Distillery Water Tank Proposed Plan
	1453-WT-F000-E-00	Distillery Water Tank Proposed West Elevation
PLANNING DIRECTION DRAWING NUMBER 75	1433-W1-F000-E-00	Distinctly Water Farm Froposed West Elevation

CONSERVATION AREA CONSENT DRAWING NUMBER	DRAWING/DOCUMENT NUMBER	TITLE
CONSERVATION AREA CONSENT DRAWING NUMBER 01	1453-KP-G710-XP-01	Kennington Park Head House & Community Centre Demolition Site Plan
CONSERVATION AREA CONSENT DRAWING NUMBER 02	1453-KP-F000-XE-02	Kennington Park Head House & Community Centre Existing Lodge Showing Demolition
CONSERVATION AREA CONSENT DRAWING NUMBER 03	GRNLEB-SDA-ST-XX-DR-ARC-43515	Kennington Park - Photographs of Existing Buildings
CONSERVATION AREA CONSENT DRAWING NUMBER 04	GRNLEB-SDA-ST-XX-DR-ARC-44500	Kennington Green - Existing Site Plan Showing Demolition
CONSERVATION AREA CONSENT DRAWING NUMBER 05	1453-KG-F000-XE-02	Kennington Green Head House Existing Elevation Showing Demolition
CONSERVATION AREA CONSENT DRAWING NUMBER 06	GRNLEB-SDA-ST-XX-DR-ARC-44515	Kennington Green - Photographs of Existing Buildings



02	JP	СВ	SL	10.04.13	DRAWING LIST AND TITLE AMENDED.
01	JP	СВ	SL	27.03.13	FIRST DRAWN. FORMAL ISSUE.
Rev	Ву	Chkd	Арр	Date	Description

### **Transport for London**

**studiodare**ARCHITECTS



Buro Happold Consulting Engineers

Project: NORTHERN LINE EXTENSION
TO BATTERSEA
PLANNING DIRECTION DRAWINGS

Drawing:

INDEX OF PLANNING DIRECTION AND CONSERVATION AREA CONSENT DRAWINGS - SHEET 2 OF 2

S4	FORMAL ISSUE TO CLIENT
SA	FORMAL ISSUE TO CLIENT

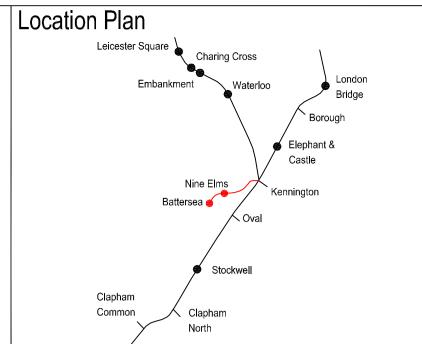
Drawn by: JP	Date: 21/03/2013	
Checked by: CB	Date: 21/03/2013	
Approved by: SL	Date: 21/03/2013	

Drawing Scale: NOT TO SCALE

Drawing No.:

GRNLEB-HGL-TU-XX-DR-TUN-50301

Revision:
02



Notes:

1. DO NOT SCALE FROM THIS DRAWING.

This drawing is illustrative only.

02	JP	СВ	SL	27.03.13	FORMAL ISSUE
01	JP	СВ	SL	30.01.13	FIRST DRAWN
Davi	р.,	Chled	Δ	Data	Description

#### **Transport for London**

**studiodare**ARCHITECTS

Halcrow Group Ltd.
A CH2M HILL COMPANY
Elms House, 43 Brook Green
Hammersmith, London W6 7EF
TEL: 020 3479 8000
FAX: 020 3479 8001
www.halcrow.com

**Halcrow** 

Buro Happold Consulting Engineers

NORTHERN LINE EXTENSION
TO BATTERSEA
PLANNING DIRECTION DRAWINGS

TUNNELS AND SHAFTS SHEETS KEY PLAN

Suitability:	FORMAL ISSUE TO CLIENT
Drawn by: JP	Date: 28/01/2013

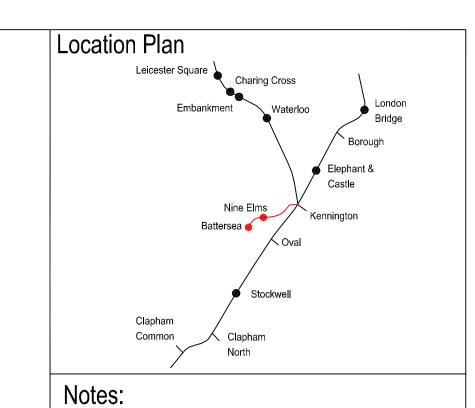
Date: 28/01/2013

Date: 28/01/2013 Drawing Scale: NOT TO SCALE

Drawing No.:
GRNLEB-HGL-TU-XX-DR-TUN-50200

Revision:
02





1. DO NOT SCALE FROM THIS DRAWING.

Key:

STATION AND ANCILLARY STRUCTURES TUNNELS AND SHAFTS

DEEMED PLANNING PERMISSION BOUNDARY

This drawing is illustrative only.

SCALE 1:1250 (A1) SCALE 1:2500 (A3) METRES

03 JP CB SL 25.03.13 MINOR CHANGES. FORMAL ISSUE. 02 JP CB SL 08.03.13 DEEMED PLANNING PERMISSION BOUNDARY ADDED. DEEP DATUM POINTS ADDED. 01 JP CB SL 30.01.13 FIRST DRAWN Rev By Chkd App Date

**Transport for London** 

**studiodare**ARCHITECTS

Buro Happold Consulting Engineers

Halcrow Group Ltd.
A CH2M HILL COMPANY
Elms House, 43 Brook Green
Hammersmith, London W6 7EF
TEL: 020 3479 8000
FAX: 020 3479 8001
www.halcrow.com

**Halcrow** 

NORTHERN LINE EXTENSION TO BATTERSEA PLANNING DIRECTION DRAWINGS

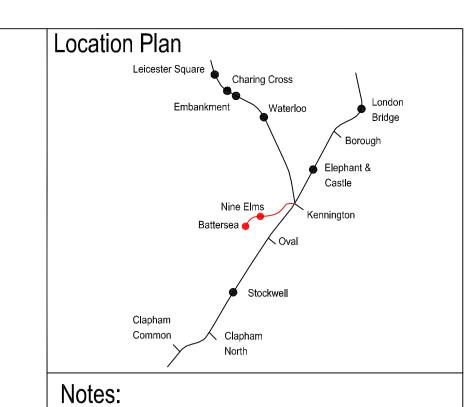
TUNNELS AND SHAFTS LOCATION PLAN SHEET 1 OF 7

FORMAL ISSUE TO CLIENT Date: 28/01/2013

Checked by: CB Date: 28/01/2013 Date: 28/01/2013 Approved by: SL Drawing Scale: 1:1250 @A1







1. DO NOT SCALE FROM THIS DRAWING.

Key:

STATION AND ANCILLARY STRUCTURES

TUNNELS AND SHAFTS DEEMED PLANNING PERMISSION BOUNDARY

This drawing is illustrative only.

SCALE 1:1250 (A1) SCALE 1:2500 (A3)

03 JP CB SL 27.03.13 FORMAL ISSUE.

	03	JF	СБ	5	27.03.13	TORMAL ISSUE.
						DRAWING TITLE CHANGED.
	02	JP	СВ	SL	08.03.13	DEEMED PLANNING PERMISSION
						BOUNDARY ADDED.
						DEEP DATUM POINTS ADDED.
	01	JP	СВ	SL	30.01.13	FIRST DRAWN
	Rev	Ву	Chkd	Арр	Date	Description

# **Transport for London**

**studiodare**ARCHITECTS



Halcrow Group Ltd.
A CH2M HILL COMPANY
Elms House, 43 Brook Green
Hammersmith, London W6 7EF
TEL: 020 3479 8000
FAX: 020 3479 8001
www.halcrow.com

**Halcrow** 

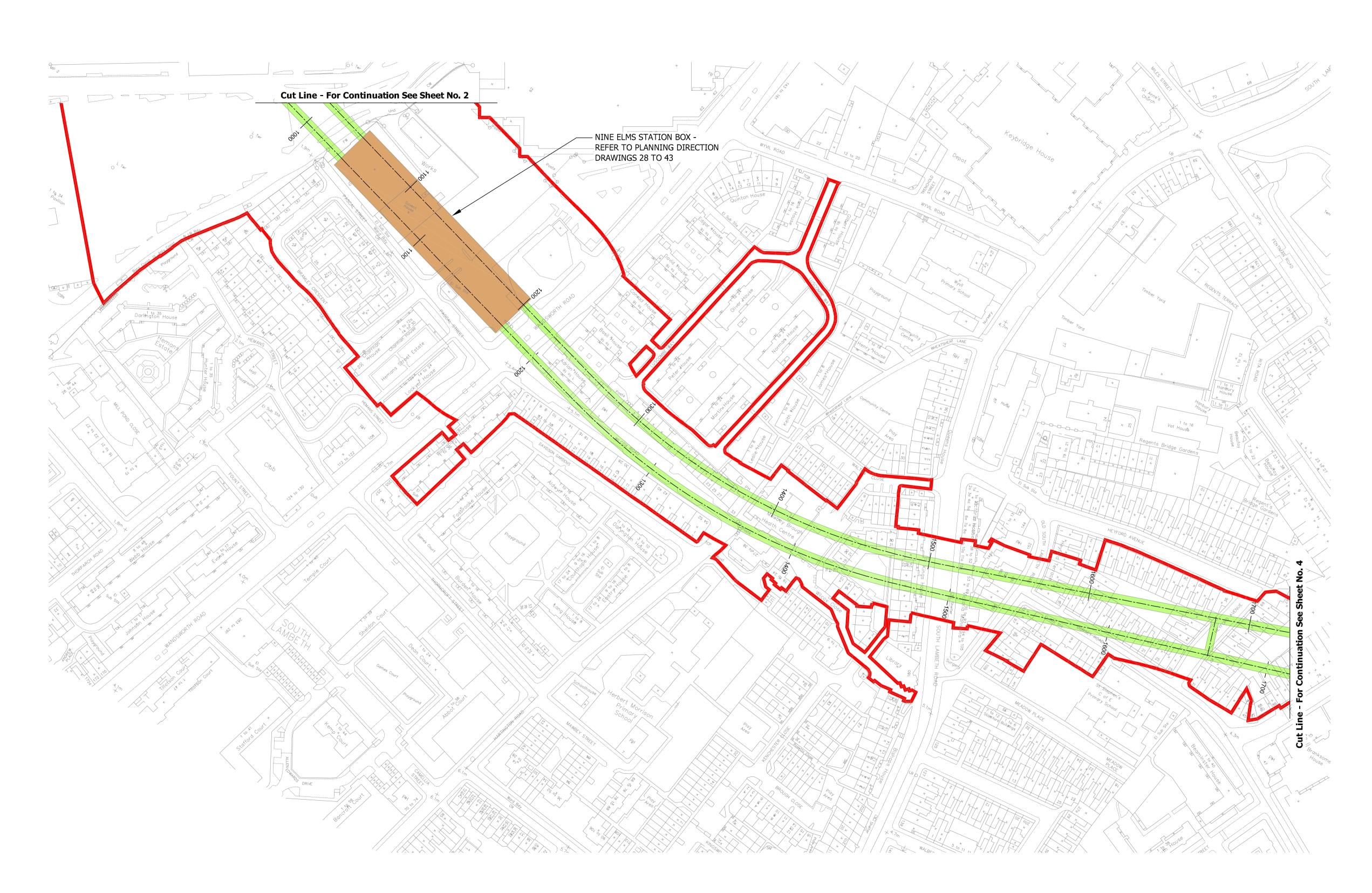
Project: NORTHERN LINE EXTENSION
TO BATTERSEA
PLANNING DIRECTION DRAWINGS

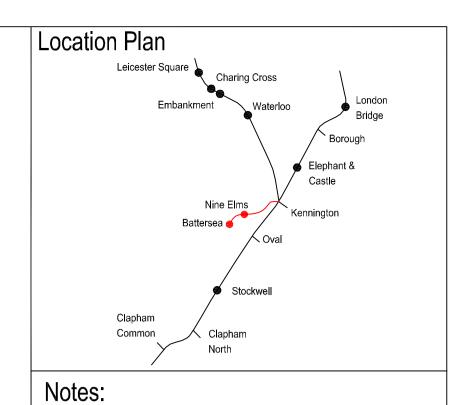
TUNNELS AND SHAFTS LOCATION PLAN SHEET 2 OF 7

S4 FORMAL ISSUE TO CLIENT

Date: 28/01/2013 Date: 28/01/2013 Date: 28/01/2013 Approved by: SL Drawing Scale: 1:1250 @A1

Drawing No.: GRNLEB-HGL-TU-XX-DR-TUN-50202 03





STATION AND ANCILLARY STRUCTURES TUNNELS AND SHAFTS DEEMED PLANNING PERMISSION BOUNDARY

1. DO NOT SCALE FROM THIS DRAWING.

This drawing is illustrative only.

SCALE 1:1250 (A1) SCALE 1:2500 (A3) METRES

03	JP	СВ	SL	27.03.13	MINOR CHANGES. FORMAL ISSUE.
02	JP	СВ	SL	08.03.13	DEEMED PLANNING PERMISSION
					BOUNDARY ADDED.
					DEEP DATUM POINTS ADDED.
01	JP	СВ	SL	30.01.13	FIRST DRAWN
Rev	Ву	Chkd	App	Date	Description
	02	02 JP 01 JP	02 JP CB 01 JP CB	02 JP CB SL  01 JP CB SL	02 JP CB SL 08.03.13  01 JP CB SL 30.01.13

## **Transport for London**

**studiodare**ARCHITECTS



Halcrow Group Ltd.
A CH2M HILL COMPANY
Elms House, 43 Brook Green
Hammersmith, London W6 7EF
TEL: 020 3479 8000
FAX: 020 3479 8001
www.halcrow.com

**Halcrow** 

NORTHERN LINE EXTENSION TO BATTERSEA
PLANNING DIRECTION DRAWINGS

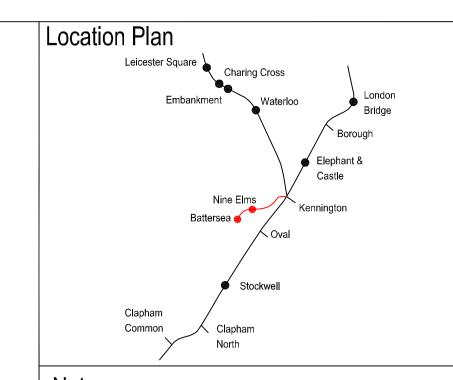
TUNNELS AND SHAFTS LOCATION PLAN SHEET 3 OF 7

Suitability: <b>S4</b>	FORMAL ISSUE TO CLIENT
Drawn by: J	P Date: 28/01/2013

Date: 28/01/2013 Date: 28/01/2013 Approved by: SL Drawing Scale: 1:1250 @A1

Drawing No.: GRNLEB-HGL-TU-XX-DR-TUN-50203 03





Notes:

1. DO NOT SCALE FROM THIS DRAWING.

Key:

STATION AND ANCILLARY STRUCTURES

TUNNELS AND SHAFTS DEEMED PLANNING PERMISSION BOUNDARY

This drawing is illustrative only.

SCALE 1:2500 (A3)

03 JP CB SL 27.03.13 FORMAL ISSUE. DRAWING TITLE CHANGED. 02 JP CB SL 08.03.13 DEEMED PLANNING PERMISSION BOUNDARY ADDED. DEEP DATUM POINTS ADDED. 01 JP CB SL 30.01.13 FIRST DRAWN

**Transport for London** 

**studiodare**ARCHITECTS

Buro Happold Consulting Engineers

Halcrow Group Ltd.
A CH2M HILL COMPANY
Elms House, 43 Brook Green
Hammersmith, London W6 7EF
TEL: 020 3479 8000
FAX: 020 3479 8001
www.halcrow.com

**Halcrow** NORTHERN LINE EXTENSION

TO BATTERSEA
PLANNING DIRECTION DRAWINGS

Project:

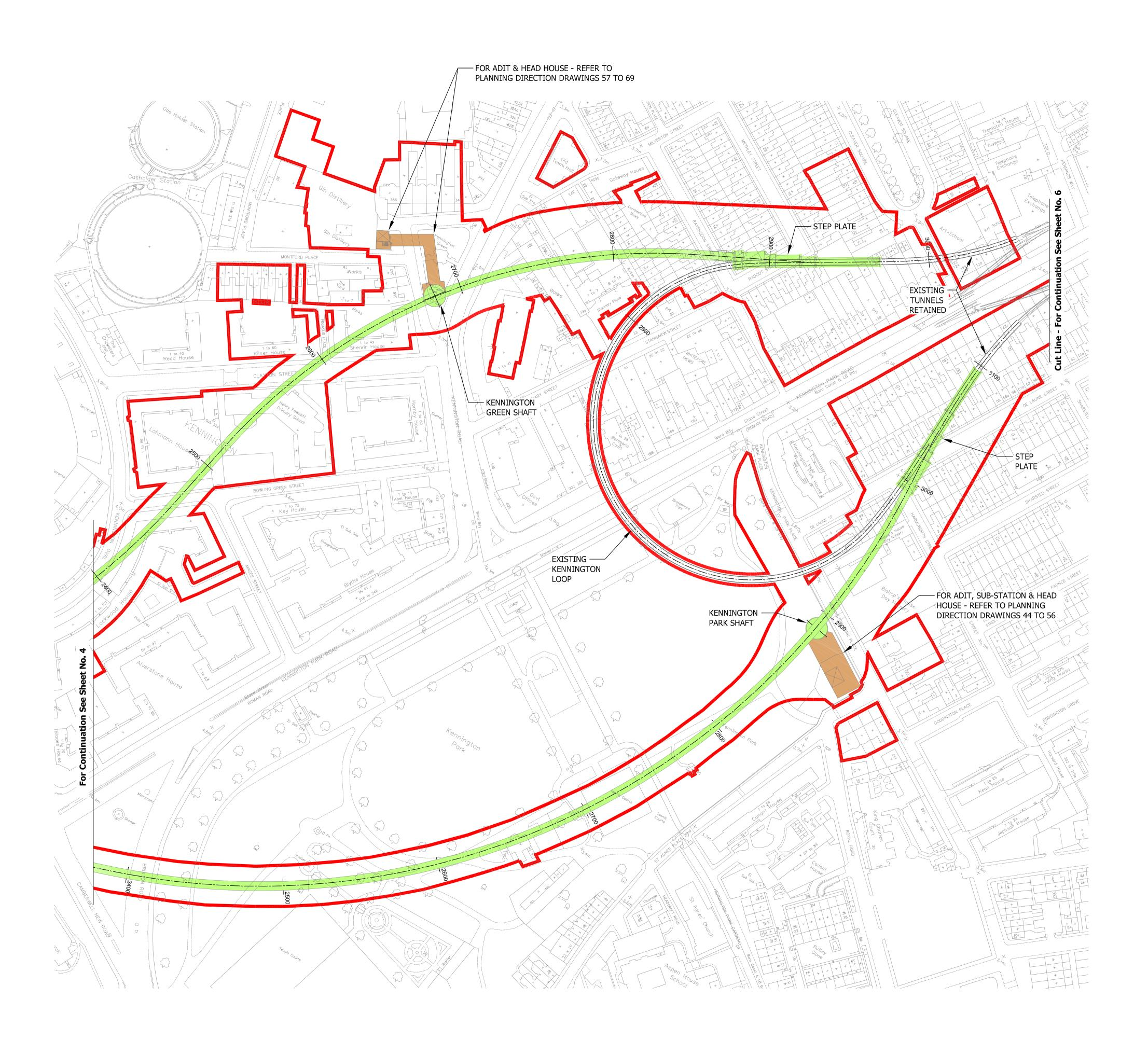
TUNNELS AND SHAFTS LOCATION PLAN SHEET 4 OF 7

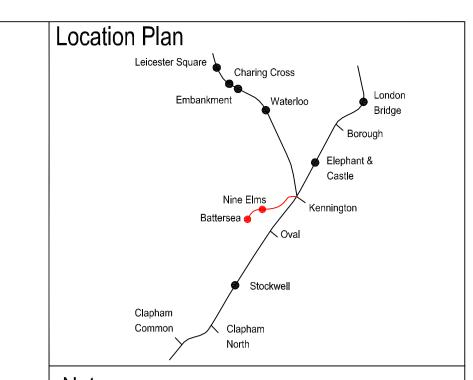
S4 FORMAL ISSUE TO CLIENT

Date: 28/01/2013 Drawn by: JP Date: 28/01/2013 Date: 28/01/2013 Approved by: SL

Drawing Scale: 1:1250 @A1

Drawing No.: GRNLEB-HGL-TU-XX-DR-TUN-50204 03





Notes:

1. DO NOT SCALE FROM THIS DRAWING.

Key:

STATION AND ANCILLARY STRUCTURES

TUNNELS AND SHAFTS

DEEMED PLANNING
PERMISSION BOUNDARY

This drawing is illustrative only.

0 10 20 30 40 50 60 70 80 90 10

SCALE 1:1250 (A1) SCALE 1:2500 (A3)

04 JP CB SL 10.04.13 MINOR CHANGES.

03 JP CB SL 27.03.13 MINOR CHANGES. FORMAL ISSUE.

02 JP CB SL 08.03.13 DEEMED PLANNING PERMISSION

BOUNDARY ADDED.

DEEP DATUM POINTS ADDED.

01 JP CB SL 30.01.13 FIRST DRAWN

Cli

**Transport for London** 

**studiodare**ARCHITECTS



**METRES** 

Halcrow Group Ltd.
A CH2M HILL COMPANY
Elms House, 43 Brook Green
Hammersmith, London W6 7EF
TEL: 020 3479 8000
FAX: 020 3479 8001
www.halcrow.com

**Halcrow** 

NORTHERN LINE EXTENSION
TO BATTERSEA
PLANNING DIRECTION DRAWINGS

Drawing:

TUNNELS AND SHAFTS LOCATION PLAN SHEET 5 OF 7

FORMAL ISSUE TO CLIENT

 Drawn by: JP
 Date: 28/01/2013

 Checked by: CB
 Date: 28/01/2013

 Approved by: SL
 Date: 28/01/2013

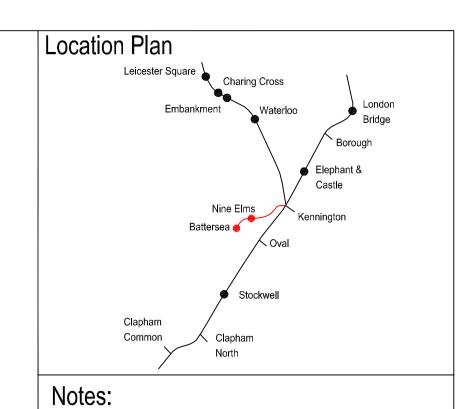
Drawing Scale: 1:1250 @A1
Drawing No.:

Drawing No.:

GRNLEB-HGL-TU-XX-DR-TUN-50205

Revision:
04





1. DO NOT SCALE FROM THIS DRAWING. Key:

STATION AND ANCILLARY STRUCTURES

TUNNELS AND SHAFTS

DEEMED PLANNING PERMISSION BOUNDARY

This drawing is illustrative only.

SCALE 1:1250 (A1) SCALE 1:2500 (A3) **METRES** 

03	JP	СВ	SL	27.03.13	MINOR CHANGES. FORMAL ISSUE.
02	JP	СВ	SL	08.03.13	DEEMED PLANNING PERMISSION
					BOUNDARY ADDED.
					DEEP DATUM POINTS ADDED.
01	JP	СВ	SL	30.01.13	FIRST DRAWN
Rev	Ву	Chkd	Арр	Date	Description
	02	02 JP	02 JP CB 01 JP CB	02 JP CB SL 01 JP CB SL	02 JP CB SL 08.03.13  01 JP CB SL 30.01.13

#### **Transport for London**

**studiodare**ARCHITECTS



Halcrow Group Ltd.
A CH2M HILL COMPANY
Elms House, 43 Brook Green
Hammersmith, London W6 7EF
TEL: 020 3479 8000
FAX: 020 3479 8001
www.halcrow.com

**Halcrow** 

NORTHERN LINE EXTENSION TO BATTERSEA
PLANNING DIRECTION DRAWINGS

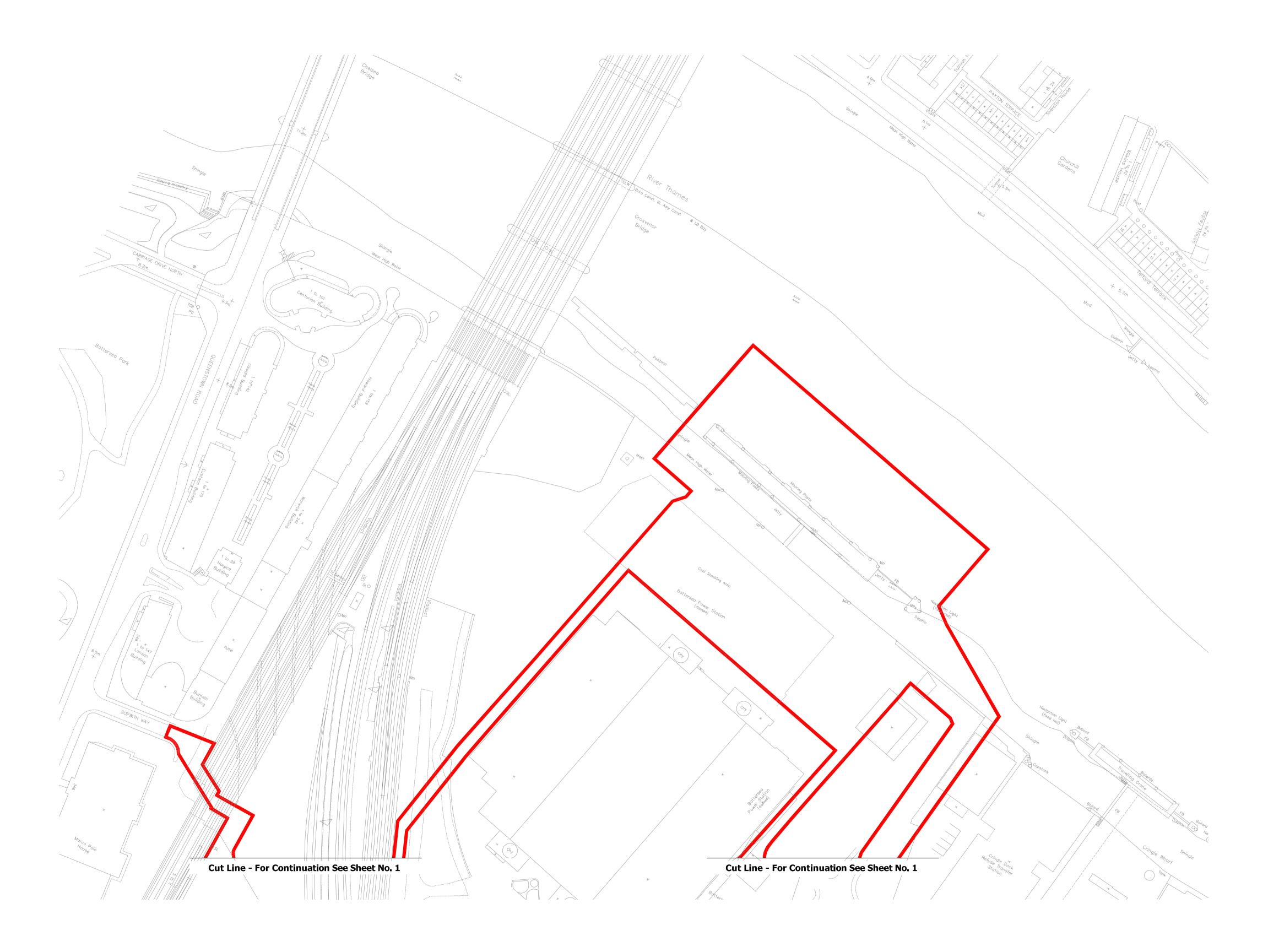
Project:

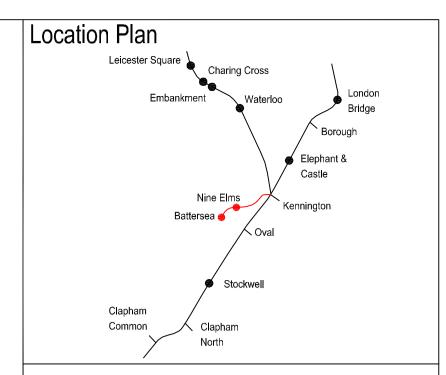
TUNNELS AND SHAFTS LOCATION PLAN SHEET 6 OF 7

S4 FOF	RMAL ISSUE TO	CLIENT
Drawn by: JP	Date: 28/01/2013	
Checked by: CB	Date: 28/01/2013	
Approved by: SL	Date: 28/01/2013	

Drawing Scale: 1:1250 @A1

GRNLEB-HGL-TU-XX-DR-TUN-50206 03





Notes:

1. DO NOT SCALE FROM THIS DRAWING.

Key:

STATION AND ANCILLARY STRUCTURES

TUNNELS AND SHAFTS

DEEMED PLANNING PERMISSION BOUNDARY

This drawing is illustrative only.

SCALE 1:1250 (A1)

SCALE 1:2500 (A3)

03 JP CB SL 27.03.13 FORMAL ISSUE. DRAWING TITLE CHANGED. 02 JP CB SL 08.03.13 DEEMED PLANNING PERMISSION BOUNDARY ADDED. DEEP DATUM POINTS ADDED. 01 JP CB SL 30.01.13 FIRST DRAWN
Rev By Chkd App Date De

#### **Transport for London**

**studiodare**ARCHITECTS



Halcrow Group Ltd.
A CH2M HILL COMPANY
Elms House, 43 Brook Green
Hammersmith, London W6 7EF
TEL: 020 3479 8000
FAX: 020 3479 8001
www.halcrow.com

**Halcrow** 

Project: NORTHERN LINE EXTENSION
TO BATTERSEA
PLANNING DIRECTION DRAWINGS

TUNNELS AND SHAFTS LOCATION PLAN SHEET 7 OF 7

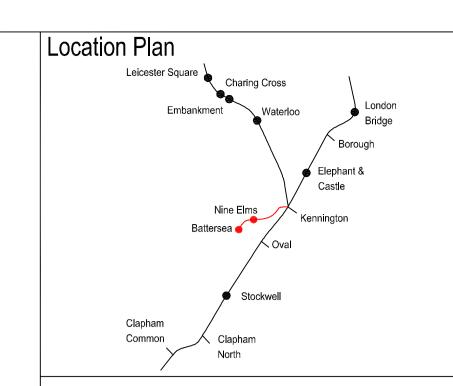
Suitability: S4	FORMAL ISSUE TO CLIENT

Date: 28/01/2013 Date: 28/01/2013 Date: 28/01/2013 Approved by: SL

Drawing Scale: 1:1250 @A1

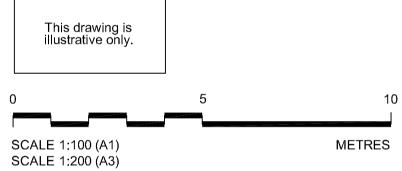
GRNLEB-HGL-TU-XX-DR-TUN-50207 03

TYPICAL RUNNING TUNNEL SECTIONS



#### Notes:

- 1. DO NOT SCALE FROM THIS DRAWING.
- 2. ALL DIMENSIONS ARE IN mm UNLESS NOTED OTHERWISE.
- 3. OVERRUN TUNNELS, PLATFORM TUNNELS AND CROSS PASSAGE SECTION CAN BE ADDED IF REQUIRED.
- 4. N.T.S. DENOTES NOT TO SCALE.



	02	JP	СВ	SL	27.03.13	MINOR CHANGES. FORMAL ISSUE.
	01	JP	СВ	SL	08.03.13	FIRST DRAWN.
	Rev	Ву	Chkd	Арр	Date	Description

#### **Transport for London**

**studiodare**ARCHITECTS



Halcrow Group Ltd.
A CH2M HILL COMPANY
Elms House, 43 Brook Green
Hammersmith, London W6 7EF
TEL: 020 3479 8000
FAX: 020 3479 8001
www.halcrow.com

**Halcrow** 

Project: NORTHERN LINE EXTENSION TO BATTERSEA PLANNING DIRECTION DRAWINGS

Drawing:

TUNNEL TYPICAL CROSS SECTIONS

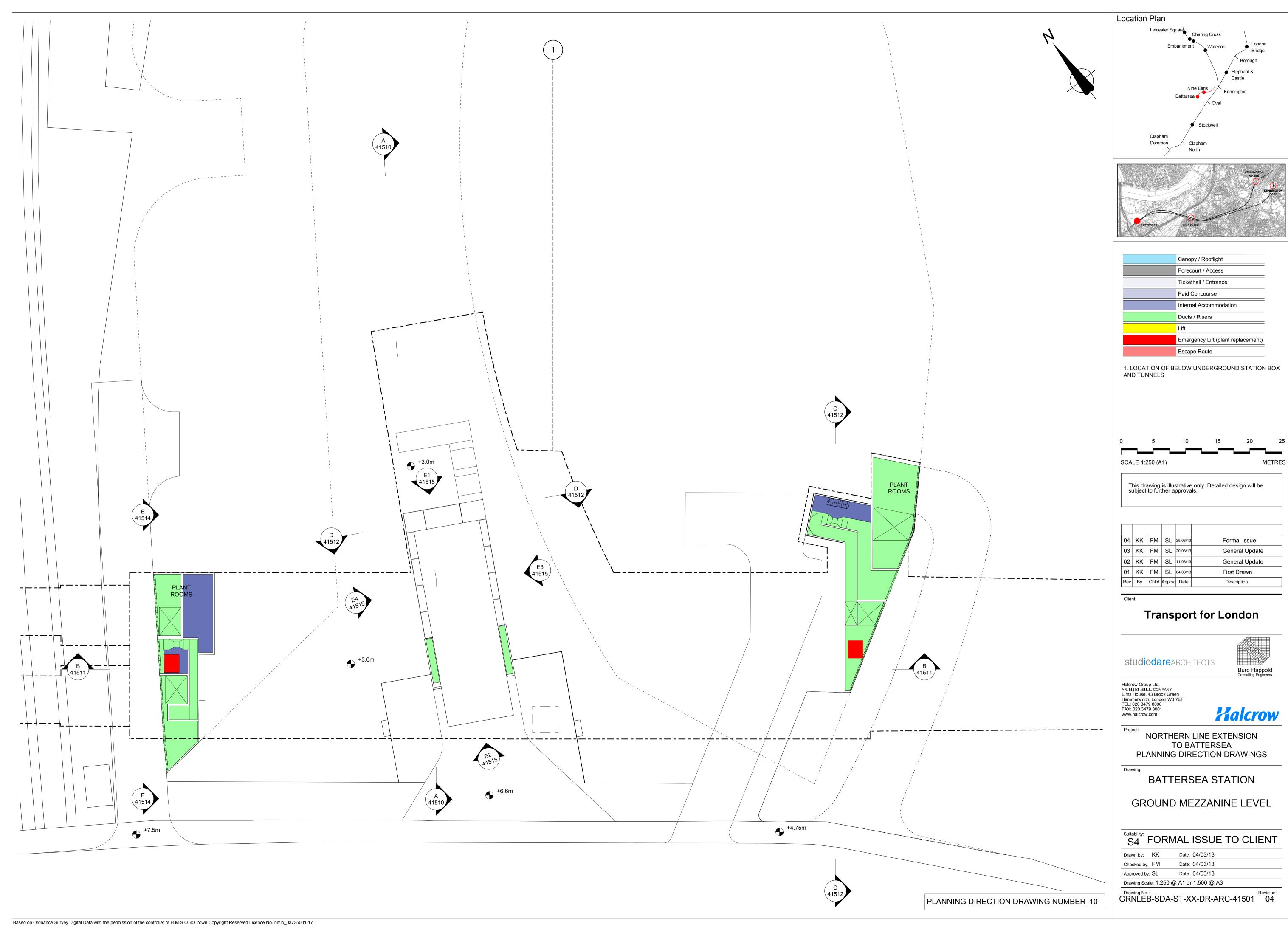
S4 FORMAL ISSUE TO CLIENT Date: 28/01/2013 Drawn by: JP Checked by: CB Date: 28/01/2013 Date: 28/01/2013 Approved by: SL

Drawing Scale: 1:100

Drawing No.:

GRNLEB-HGL-TU-XX-DR-TUN-50211

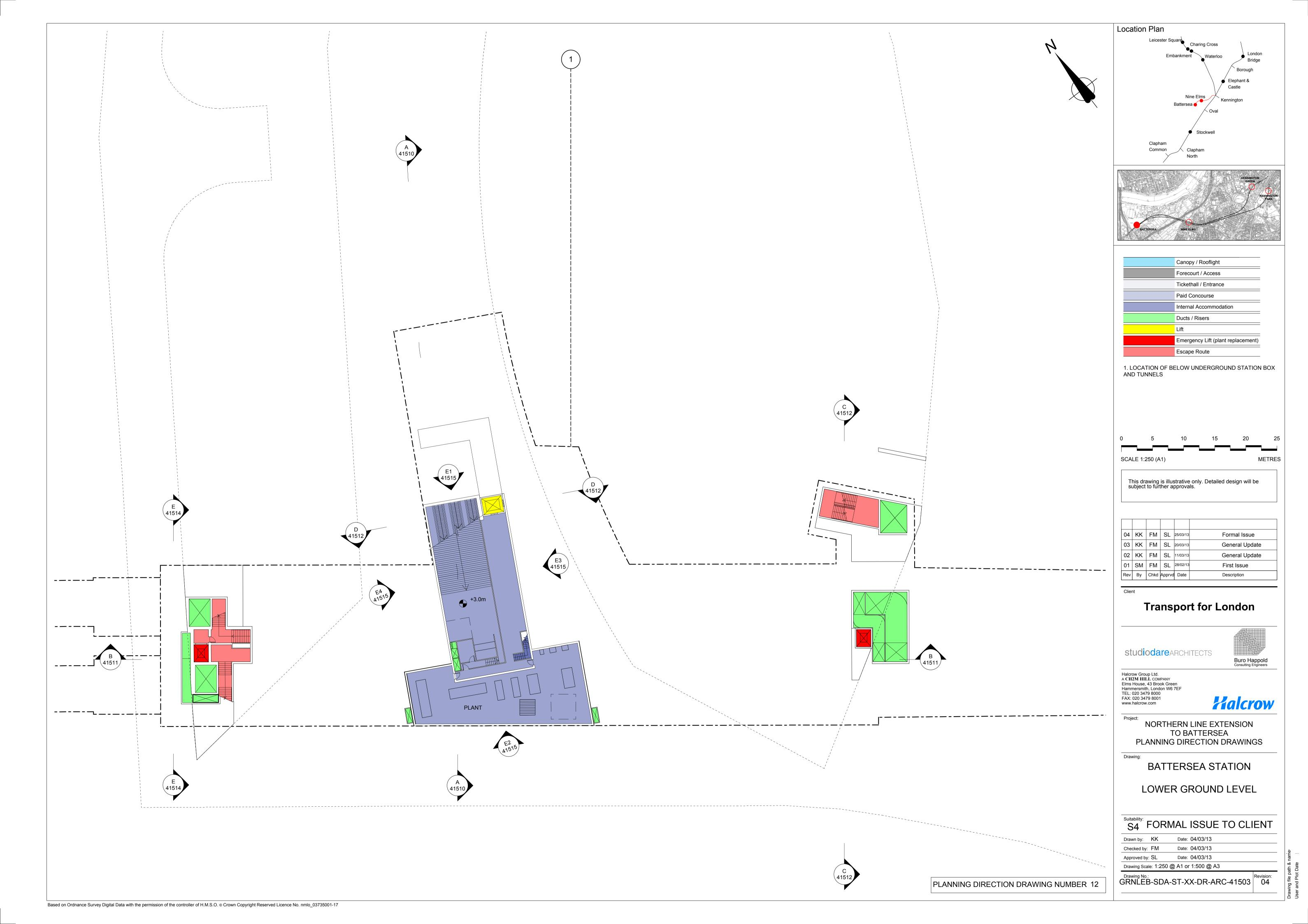
Revision:
02

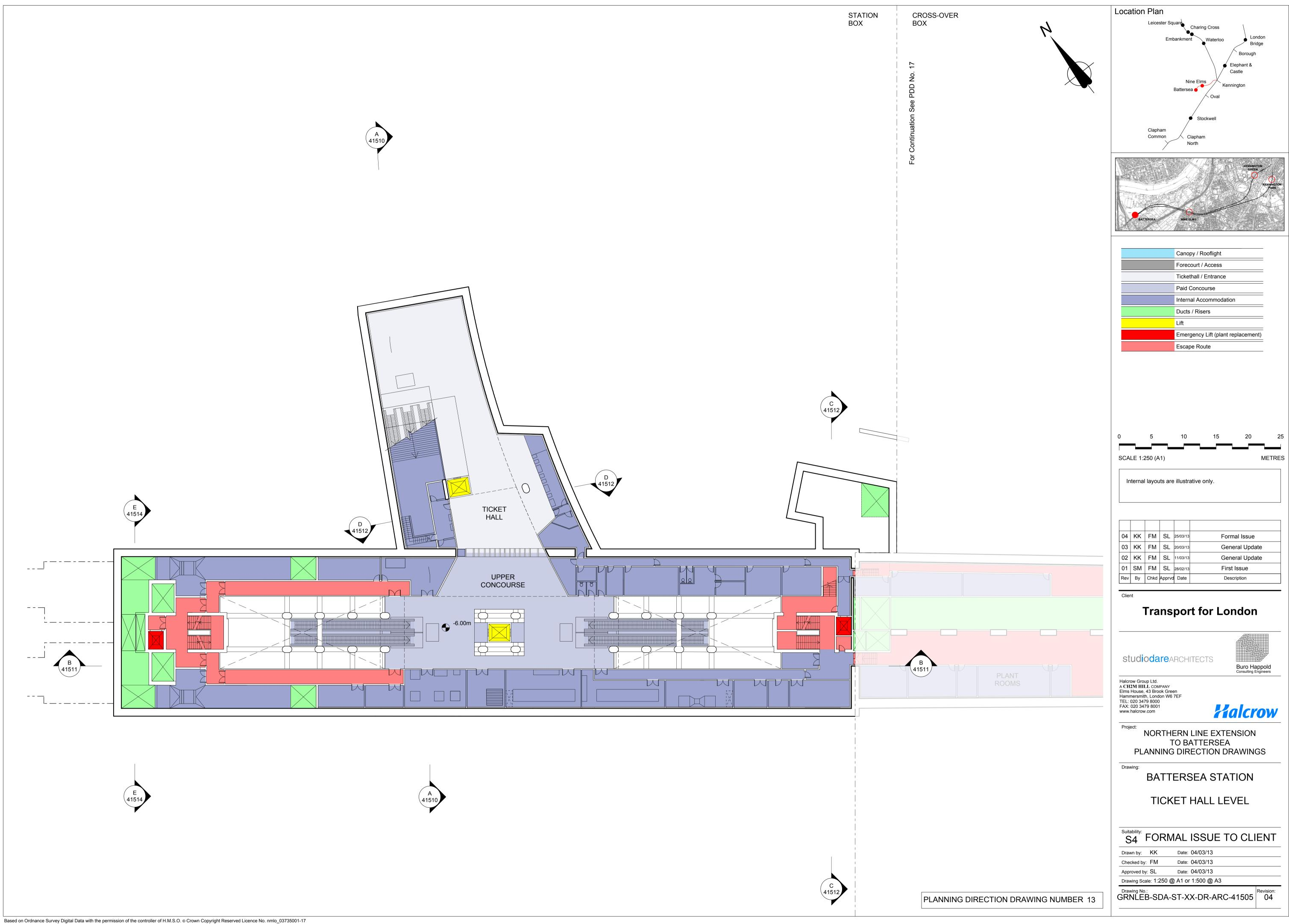


Drawing file path & name-User and Plot Date :

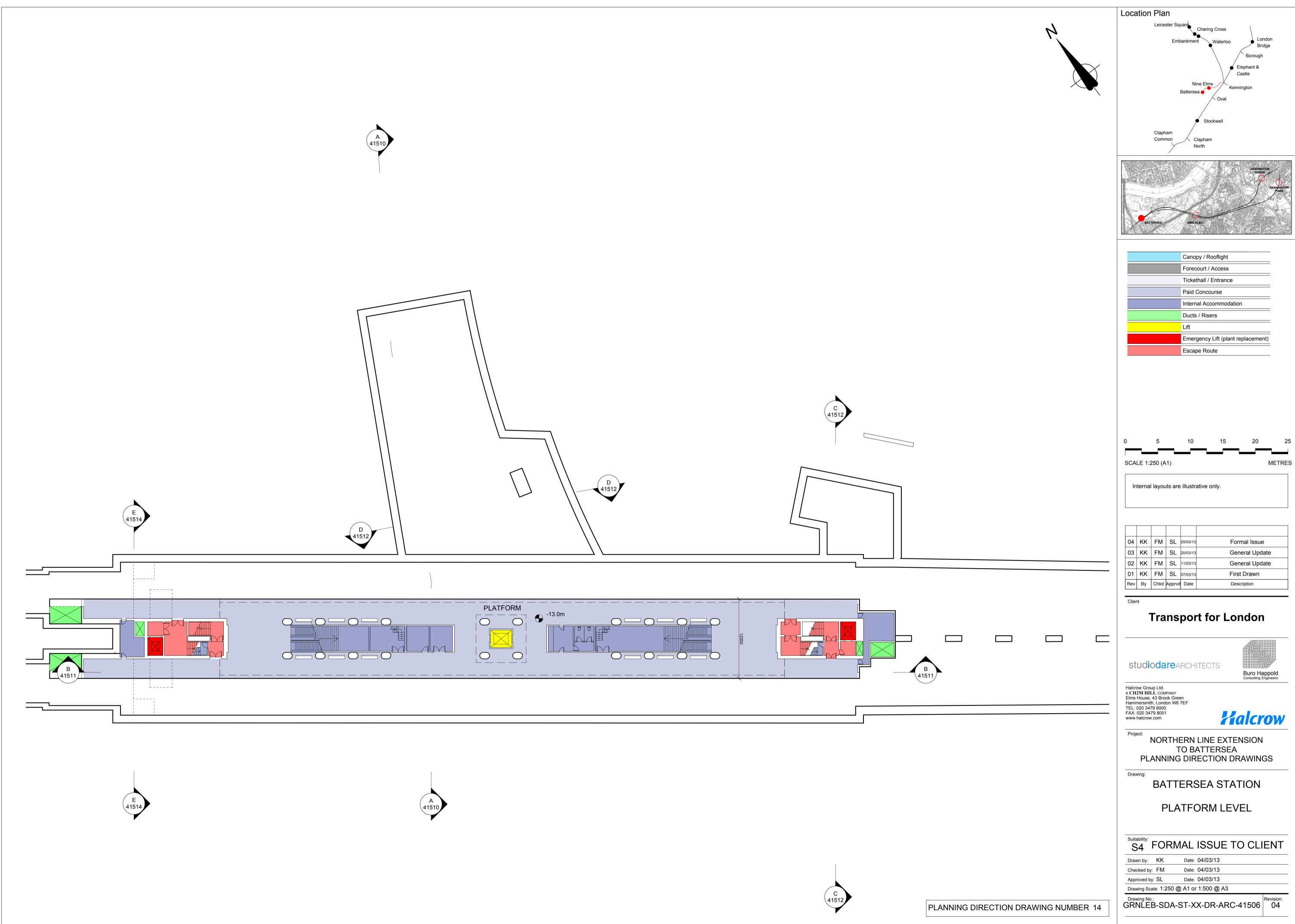


Drawing file path & name-User and Plot Date :

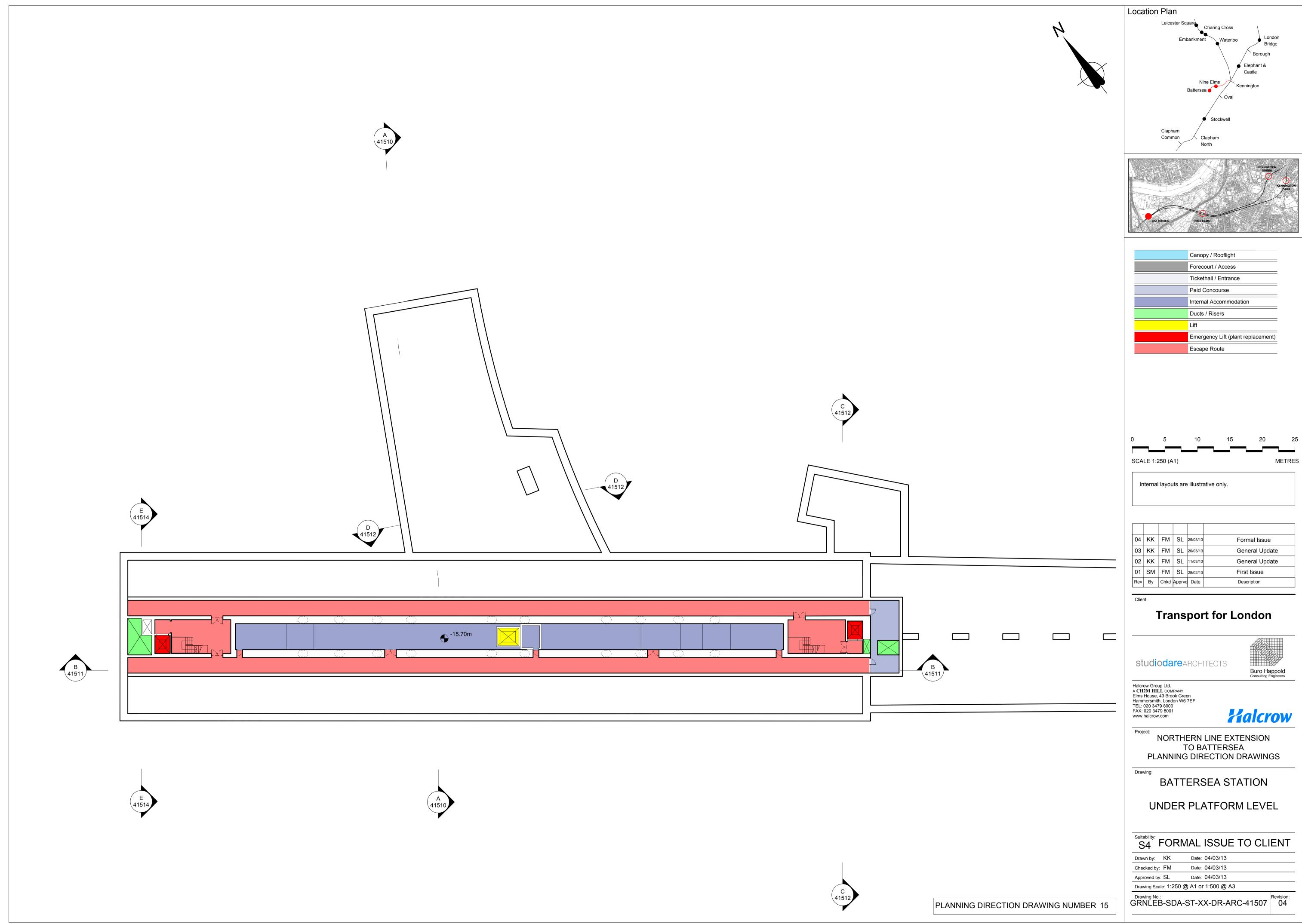




Drawing file path & name
User and Plot Date



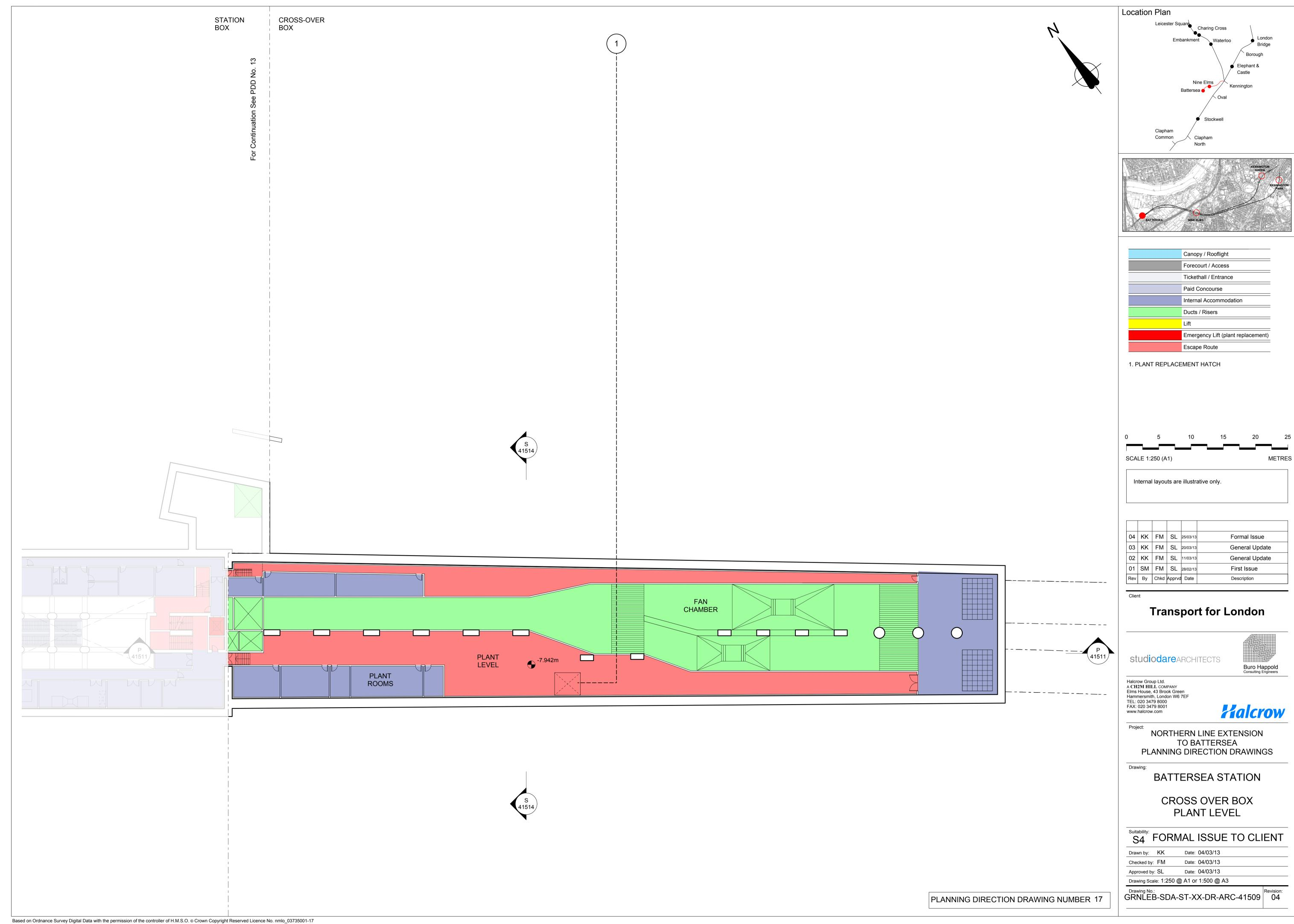
Drawing file path & name
User and Plot Date :



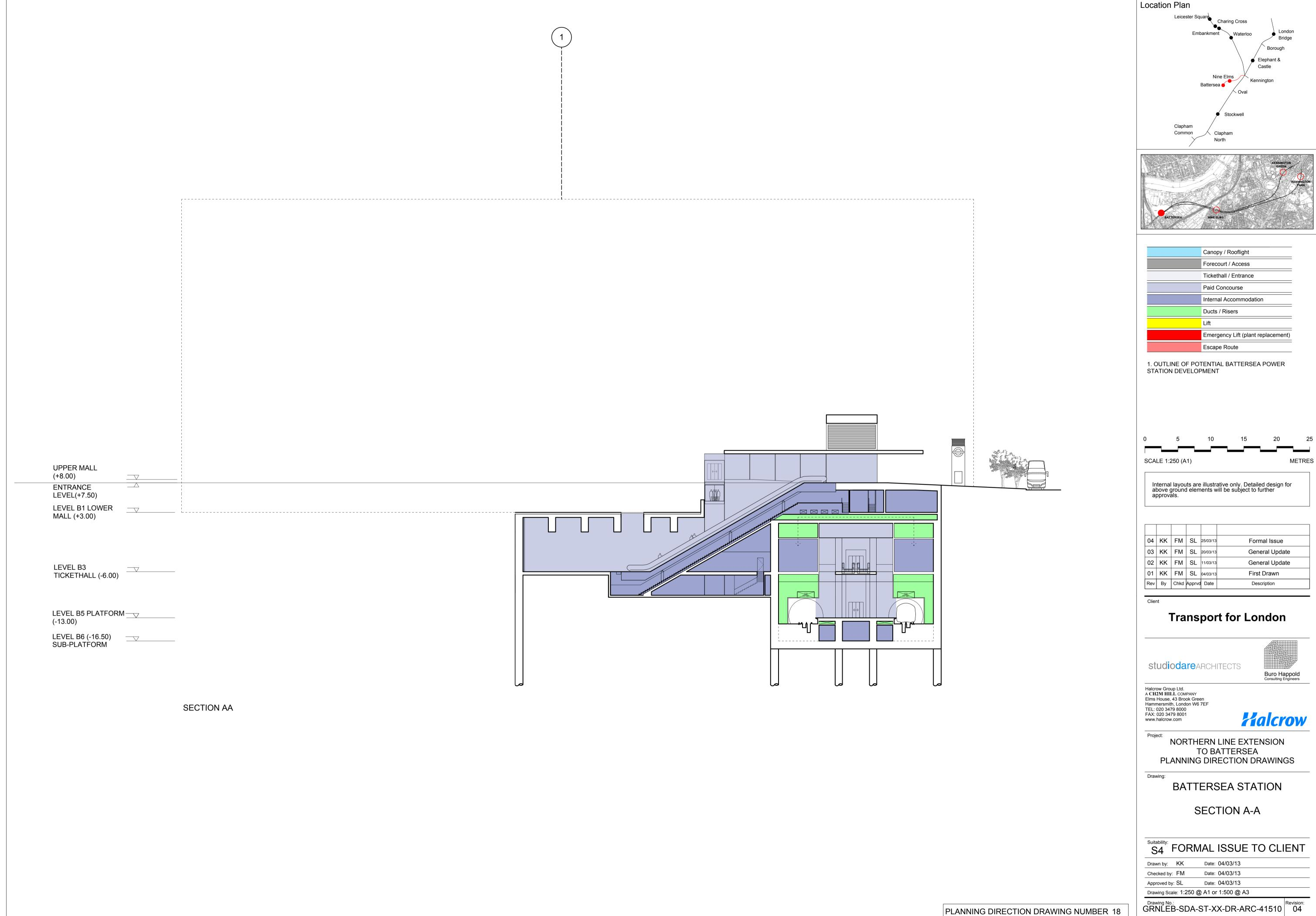
Drawing file path & name-User and Plot Date :

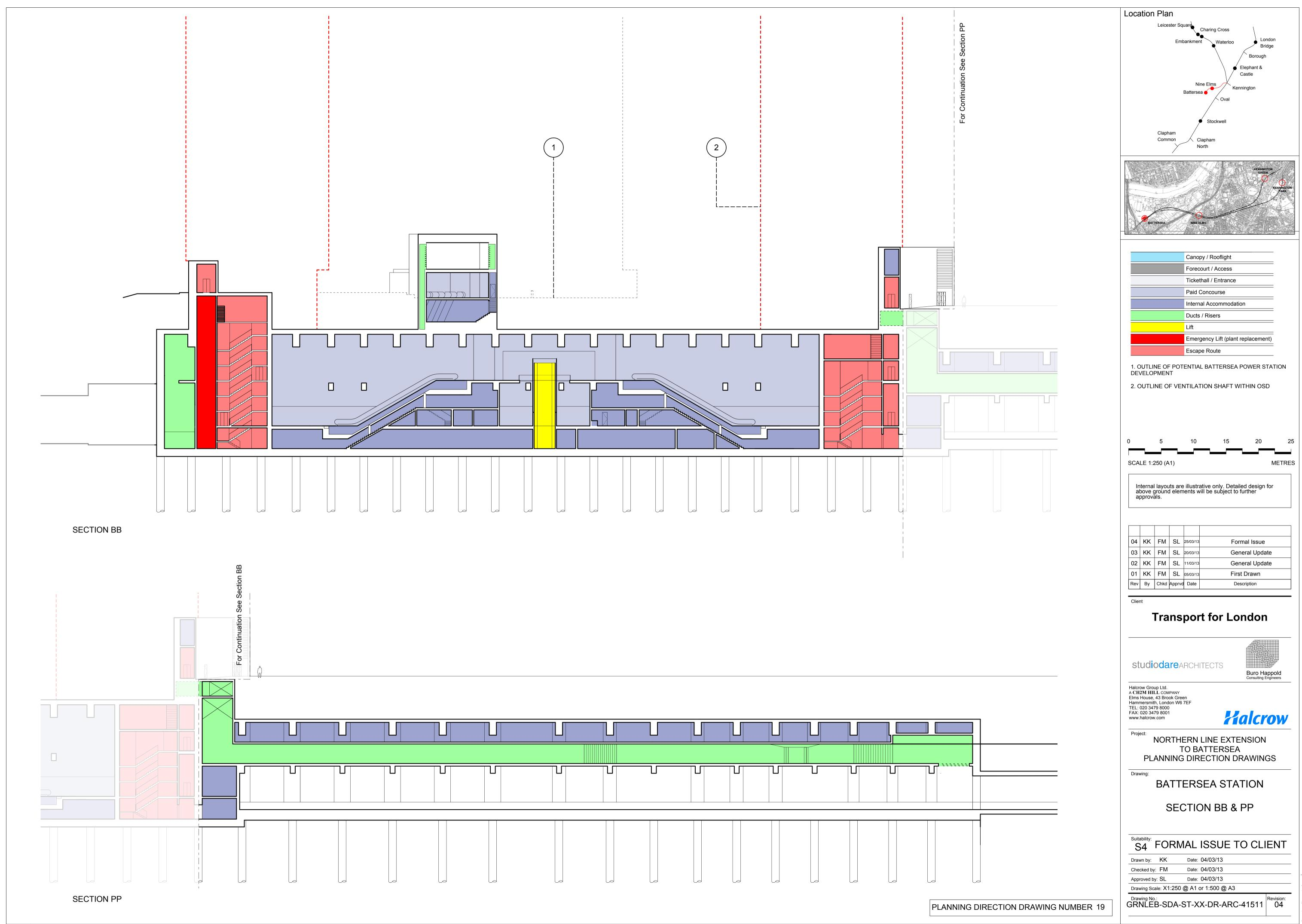


Drawing file path & name-User and Plot Date



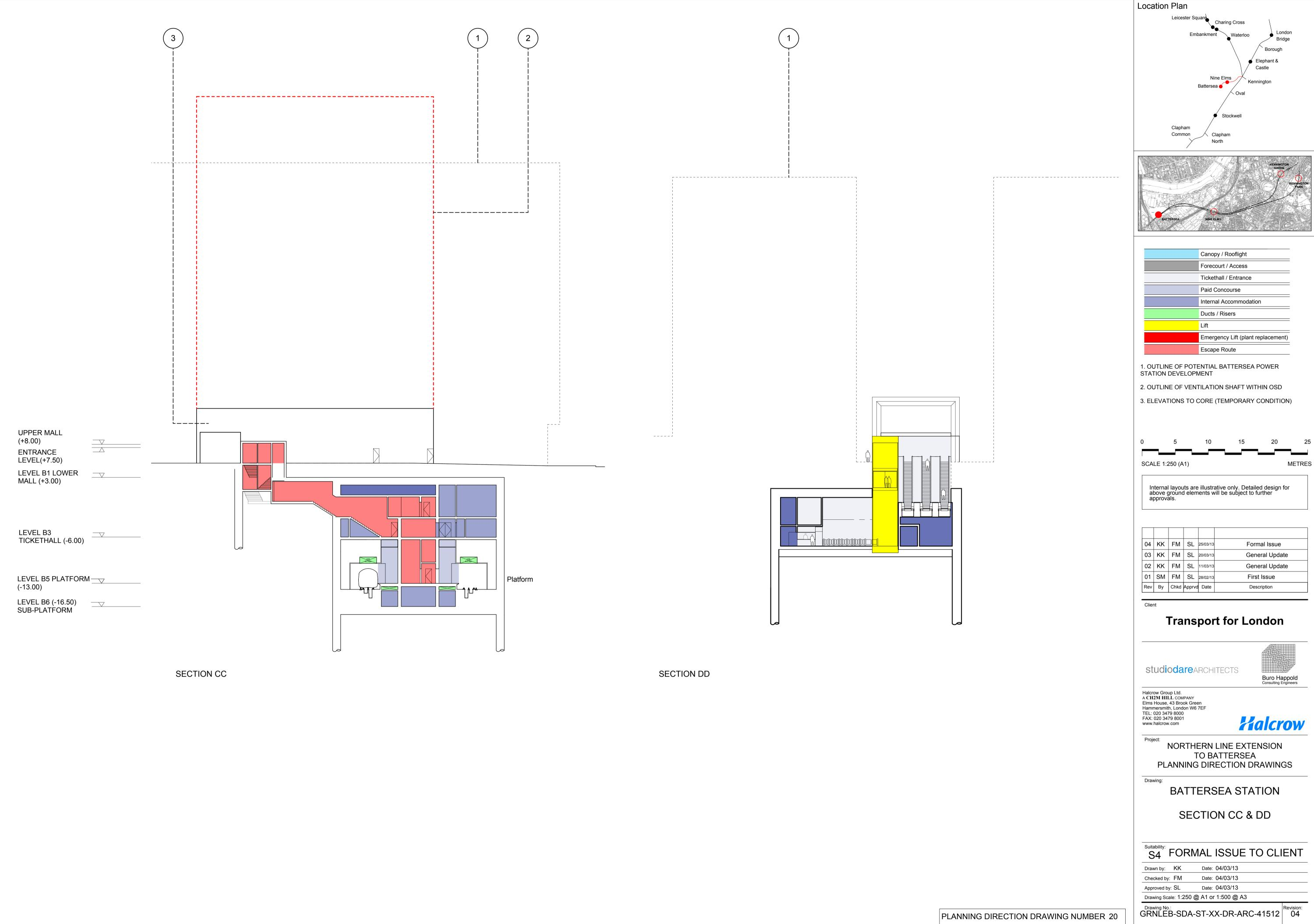
Drawing file path & name User and Plot Date

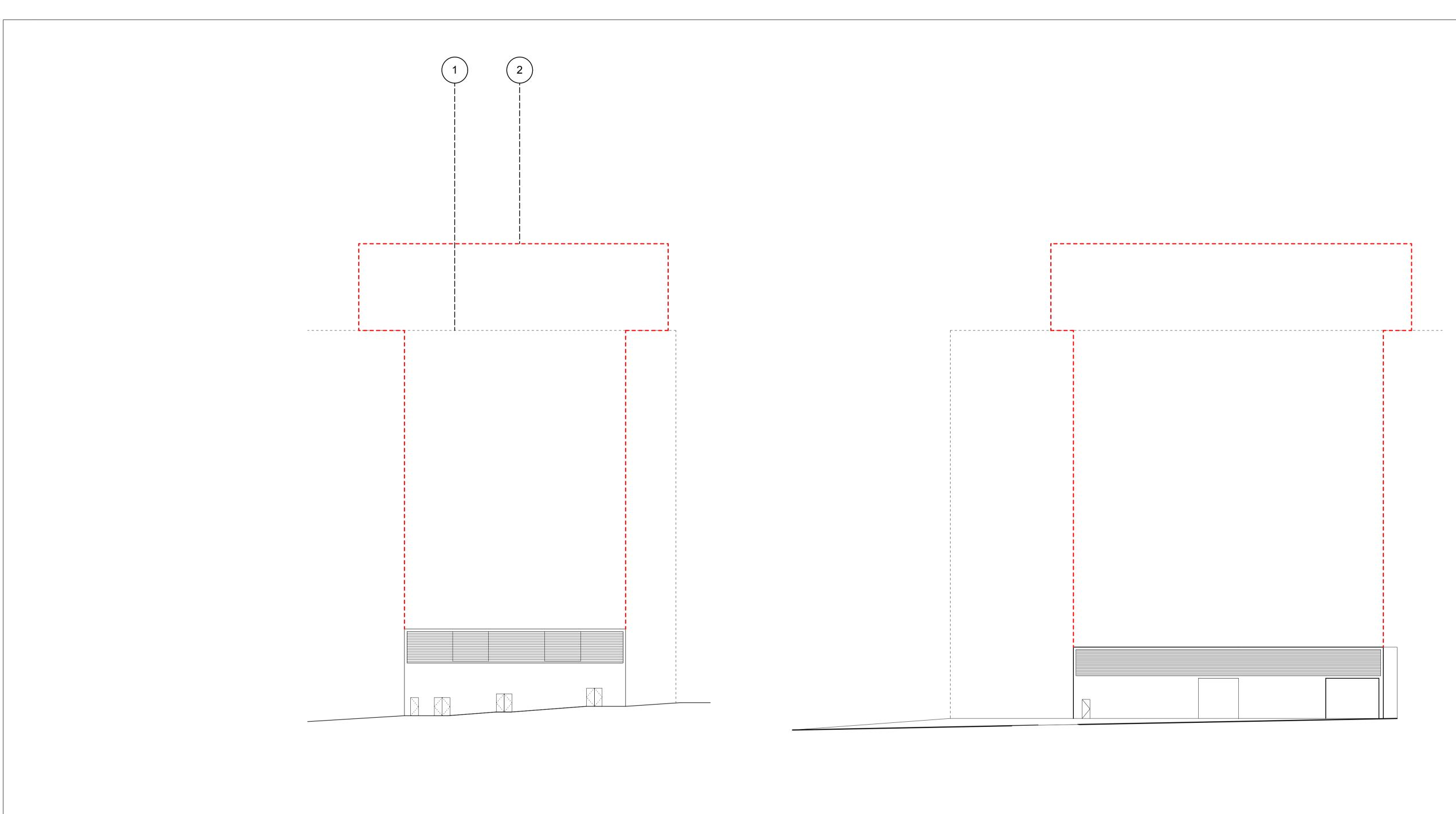




Based on Ordnance Survey Digital Data with the permission of the controller of H.M.S.O. © Crown Copyright Reserved Licence No. nmlo\_03735001-17

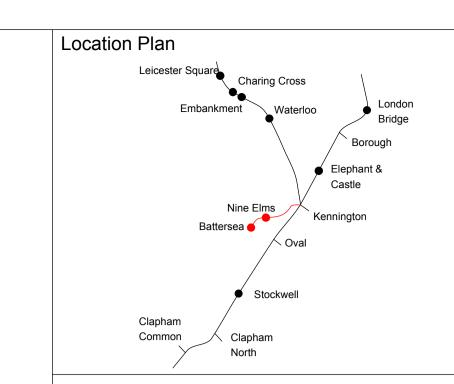
Drawing file path & name
User and Plot Date :

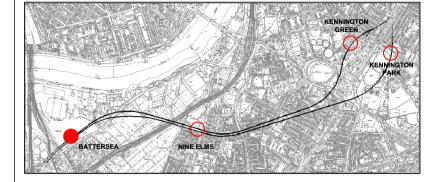





E5 ELEVATION TO WEST CORE

E6 ELEVATION TO EAST CORE

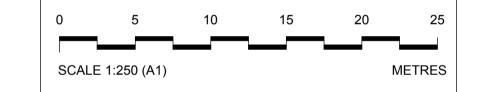






1. OUTLINE OF POTENTIAL BATTERSEA POWER STATION DEVELOPMENT

2. OUTLINE OF VENTILATION SHAFT WITHIN OSD



Internal layouts are illustrative only. Detailed design for above ground elements will be subject to further

04	KK	FM	SL	25/03/13	Formal Issue
03	KK	FM	SL	20/03/13	General Update
02	KK	FM	SL	11/03/13	General Update
01	SM	FM	SL	28/02/13	First Issue
Rev	Ву	Chkd	Apprvd	Date	Description

Client

### Transport for London

**studiodare**ARCHITECTS



Halcrow Group Ltd.
A CH2M HILL COMPANY
Elms House, 43 Brook Green
Hammersmith, London W6 7EF
TEL: 020 3479 8000
FAX: 020 3479 8001
www.halcrow.com

**Halcrow** 

NORTHERN LINE EXTENSION
TO BATTERSEA
PLANNING DIRECTION DRAWINGS

Drawing:

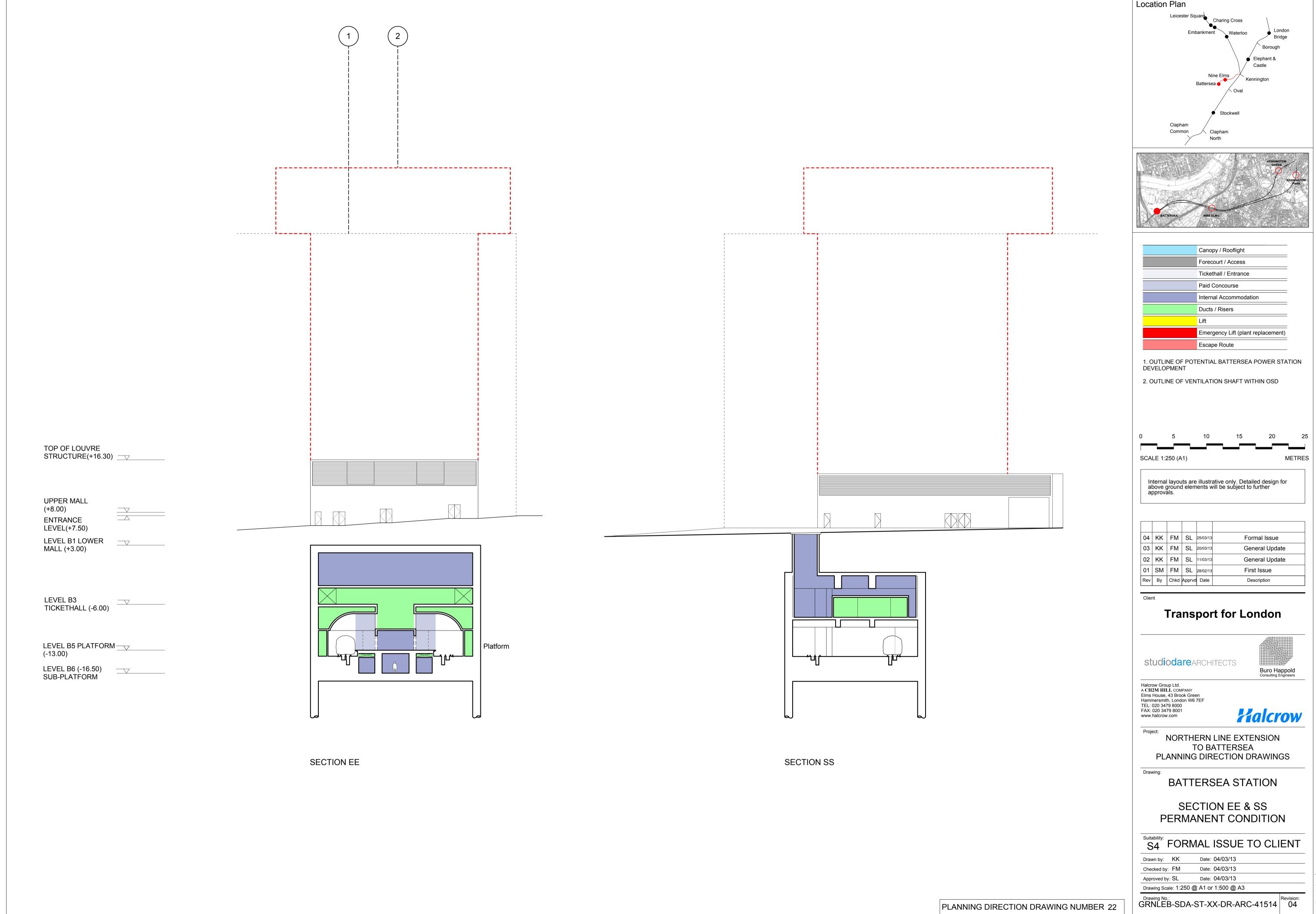
BATTERSEA STATION

ELEVATIONS TO CORES TEMPORARY CONDITION

S4 FORMAL ISSUE TO CLIENT

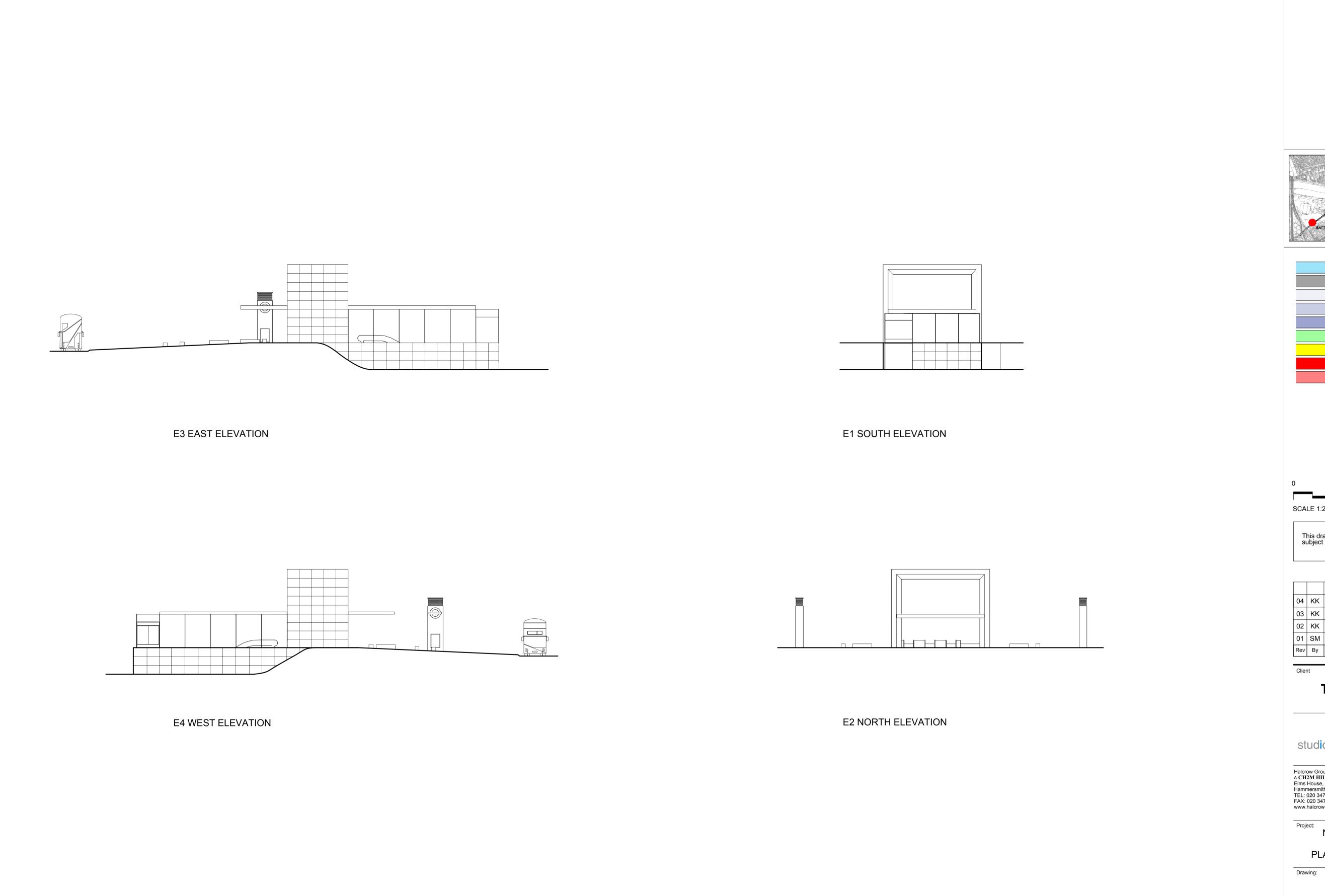
Drawn by:	KK	Date:	04/03/13
Checked by:	FM	Date:	04/03/13
Approved by:	SL	Date:	04/03/13
D	- 1:250 @	۸1 م	1.F00 @ A2

Drawing No.:
GRNLEB-SDA-ST-XX-DR-ARC-41513
Revision:
04



Based on Ordnance Survey Digital Data with the permission of the controller of H.M.S.O. © Crown Copyright Reserved Licence No. nmlo\_03735001-17


rawing file path & nameser and Plot Date

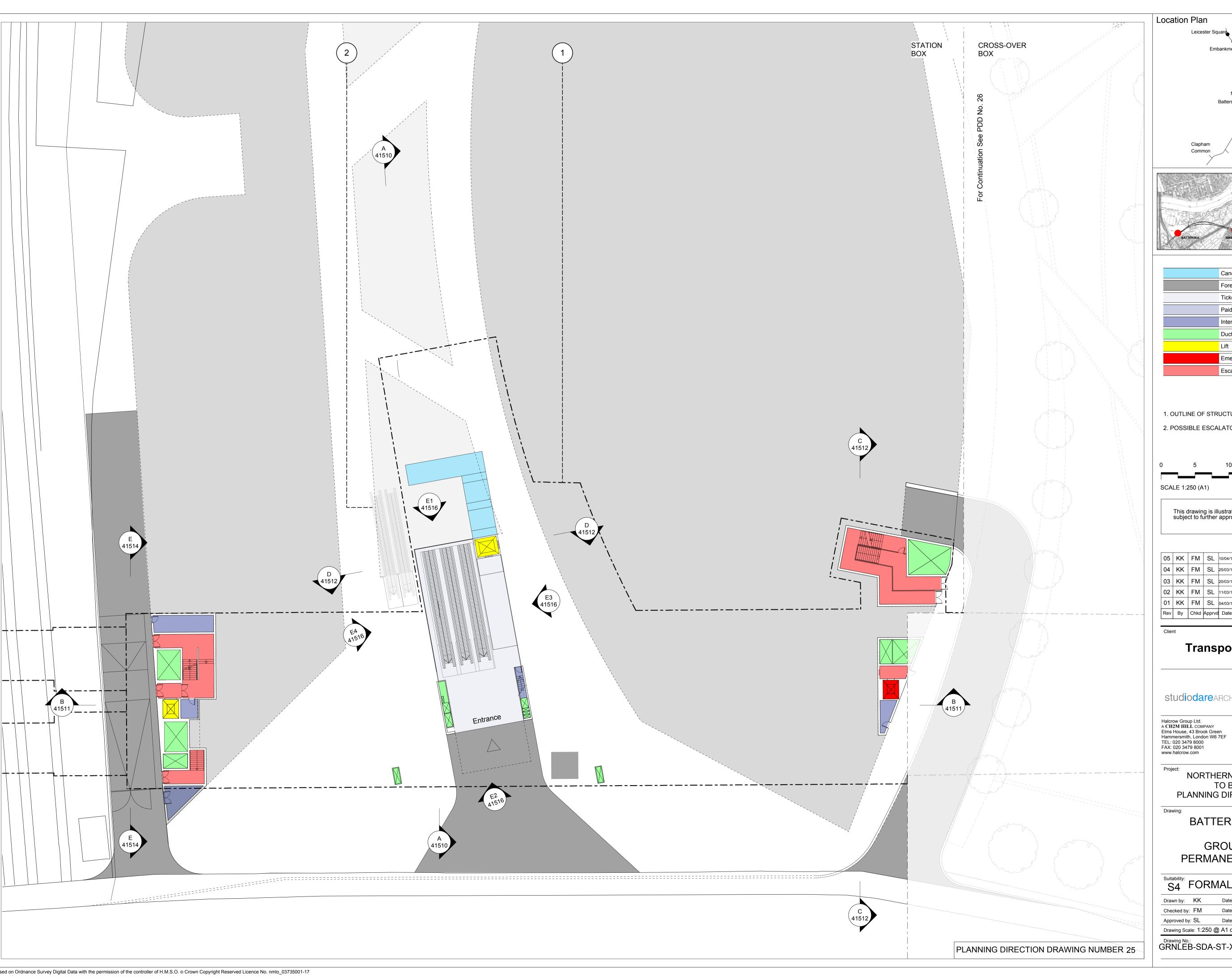


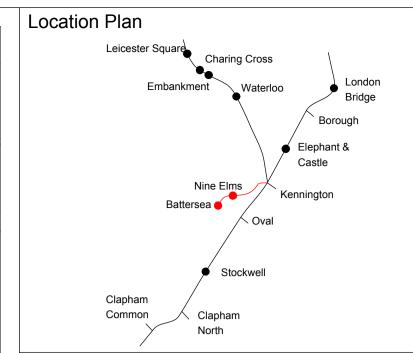
Canopy / Rooflight Forecourt / Access Tickethall / Entrance Paid Concourse Internal Accommodation Ducts / Risers Emergency Lift (plant replacement) Escape Route **METRES** SCALE 1:250 (A1) This drawing is illustrative only. Detailed design will be subject to further approvals. 04 KK FM SL 25/03/13 Formal Issue 03 KK FM SL 20/03/13 General Update 02 KK FM SL 11/03/13 General Update 01 SM FM SL 28/02/13 First Drawn Rev By Chkd Apprvd Date Description **Transport for London studiodare**ARCHITECTS Buro Happold Consulting Engineers Halcrow Group Ltd.
A CH2M HILL COMPANY
Elms House, 43 Brook Green
Hammersmith, London W6 7EF
TEL: 020 3479 8000
FAX: 020 3479 8001
www.halcrow.com NORTHERN LINE EXTENSION TO BATTERSEA PLANNING DIRECTION DRAWINGS BATTERSEA STATION **ENTRANCE ELEVATIONS** TEMPORARY CONDITION Suitability: S4 FORMAL ISSUE TO CLIENT Date: 04/03/13 Date: 04/03/13 Date: 04/03/13 Approved by: SL Drawing Scale: 1:250 @ A1 or 1:500 @ A3

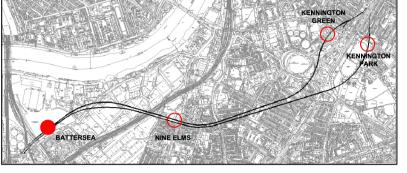
Location Plan

GRNLEB-SDA-ST-XX-DR-ARC-41515 Revision: 04





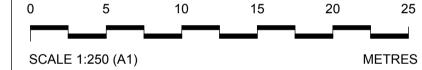




Canopy / Rooflight  Forecourt / Access  Tickethall / Entrance  Paid Concourse  Internal Accommodation
Tickethall / Entrance Paid Concourse
Paid Concourse
Internal Accommodation
Ducts / Risers
Lift
Emergency Lift (plant replacement)
Escape Route

1. OUTLINE OF STRUCTURE BELOW

2. POSSIBLE ESCALATOR BY DEVELOPER



This drawing is illustrative only. Detailed design will be subject to further approvals

- 1							
'		05	KK	FM	SL	10/04/13	General Updates
		04	KK	FM	SL	25/03/13	Formal Issue
		03	KK	FM	SL	20/03/13	General Update
		02	KK	FM	SL	11/03/13	General Update
		01	KK	FM	SL	04/03/13	First Drawn
_		Rev	Ву	Chkd	Apprvd	Date	Description

**Transport for London** 





**Halcrow** 

NORTHERN LINE EXTENSION TO BATTERSEA
PLANNING DIRECTION DRAWINGS

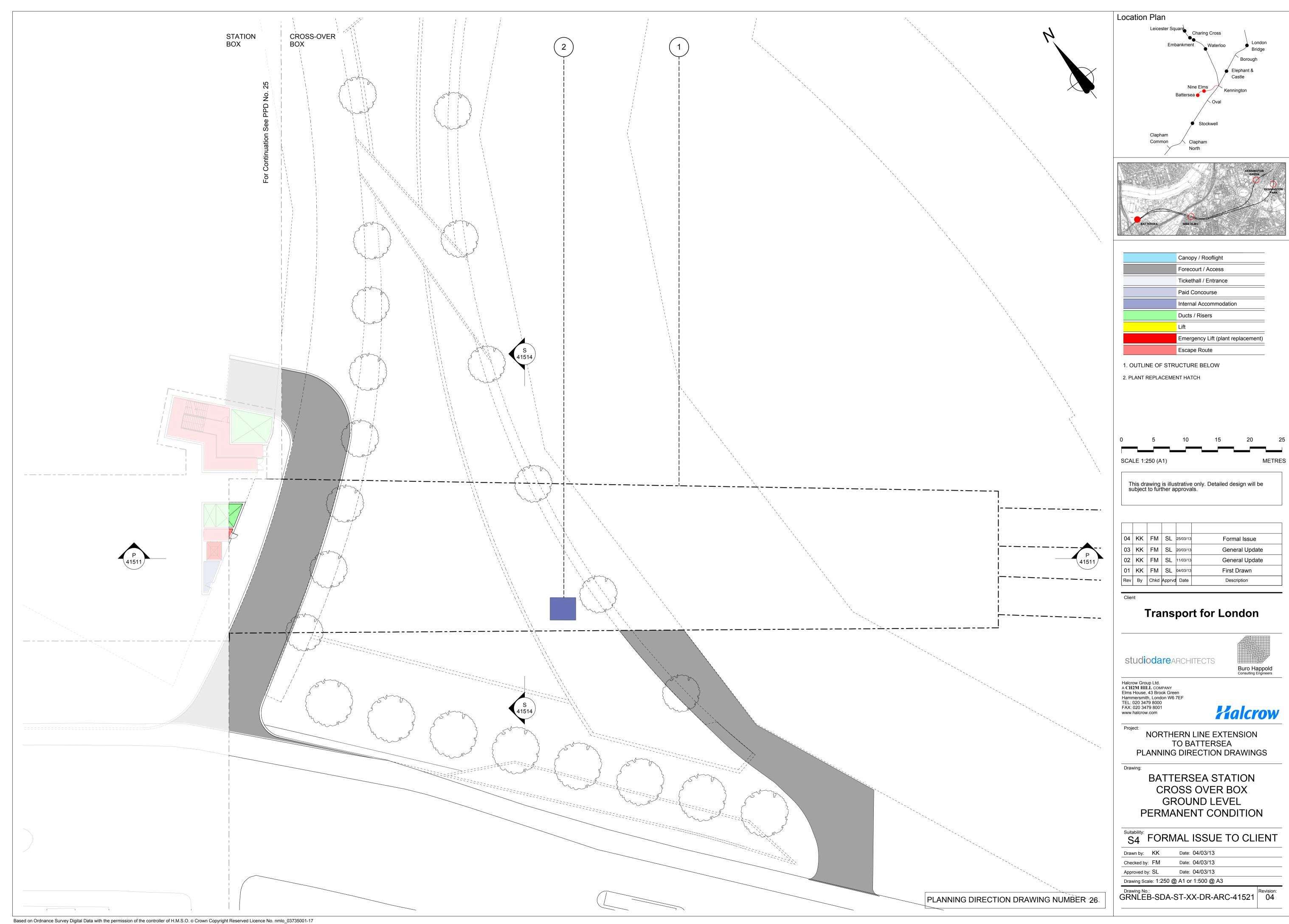
BATTERSEA STATION

**GROUND LEVEL** PERMANENT CONDITION

Suitability: S4 FORMAL ISSUE TO CLIENT

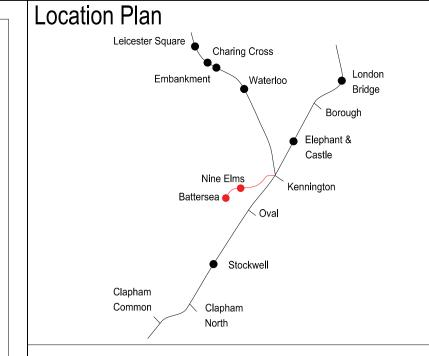
Drawn by:	KK	Date:	10/04/13
Checked by:	FM	Date:	10/04/13
Approved by:	SL	Date:	10/04/13
Drawing Scal	e: 1:250 @	A1 or	1:500 @ A3

GRNLEB-SDA-ST-XX-DR-ARC-41520 Revision: 05



Drawing file path & name-User and Plot Date :





SCALE 1:250 (A1) SCALE 1:500 (A3)

This drawing is illustrative only. Detailed design for above ground elements will be subject to further approvals



20

11	ΥT	KW	НА	27/03/13	Formal issue to client
10	YT	KW	НА	25/03/13	Formal issue
09	ΥT	KW	НА	21/03/13	Minor amendments
80	ΥT	KW	НА	18/03/13	Minor amendments
07	ΥT	KW	НА	14/03/13	Minor amendments
06	YT	KW	НА	13/03/13	Minor amendments
05	ΥT	KW	НА	11/03/13	Planning direction drawing number amended, minor changes
04	ΥT	KW	НА	07/03/13	Planning direction drawing number added
03	ΥT	KW	НА	04/03/13	Engineering changes and minor amendments
02	YT	KW	НА	27/02/13	Draft
01	ΥT	KW	НА	21/02/13	Draft
00	Ϋ́	KW	HA	19/02/13	Draft
Rev	Ву	Chkd	Арр	Date	Description

**Transport for London** 

# JOHN MCASLAN + PARTNERS

**studiodare**ARCHITECTS



Halcrow Group Ltd.
A CH2M HILL COMPANY
Elms House, 43 Brook Green
Hammersmith, London W6 7EF
TEL: 020 3479 8000
FAX: 020 3479 8001
www.halcrow.com

**Halcrow** 

NORTHERN LINE EXTENSION TO BATTERSEA PLANNING DIRECTION DRAWINGS

BATTERSEA STATION PROPOSED

LANDSCAPE MASTERPLAN

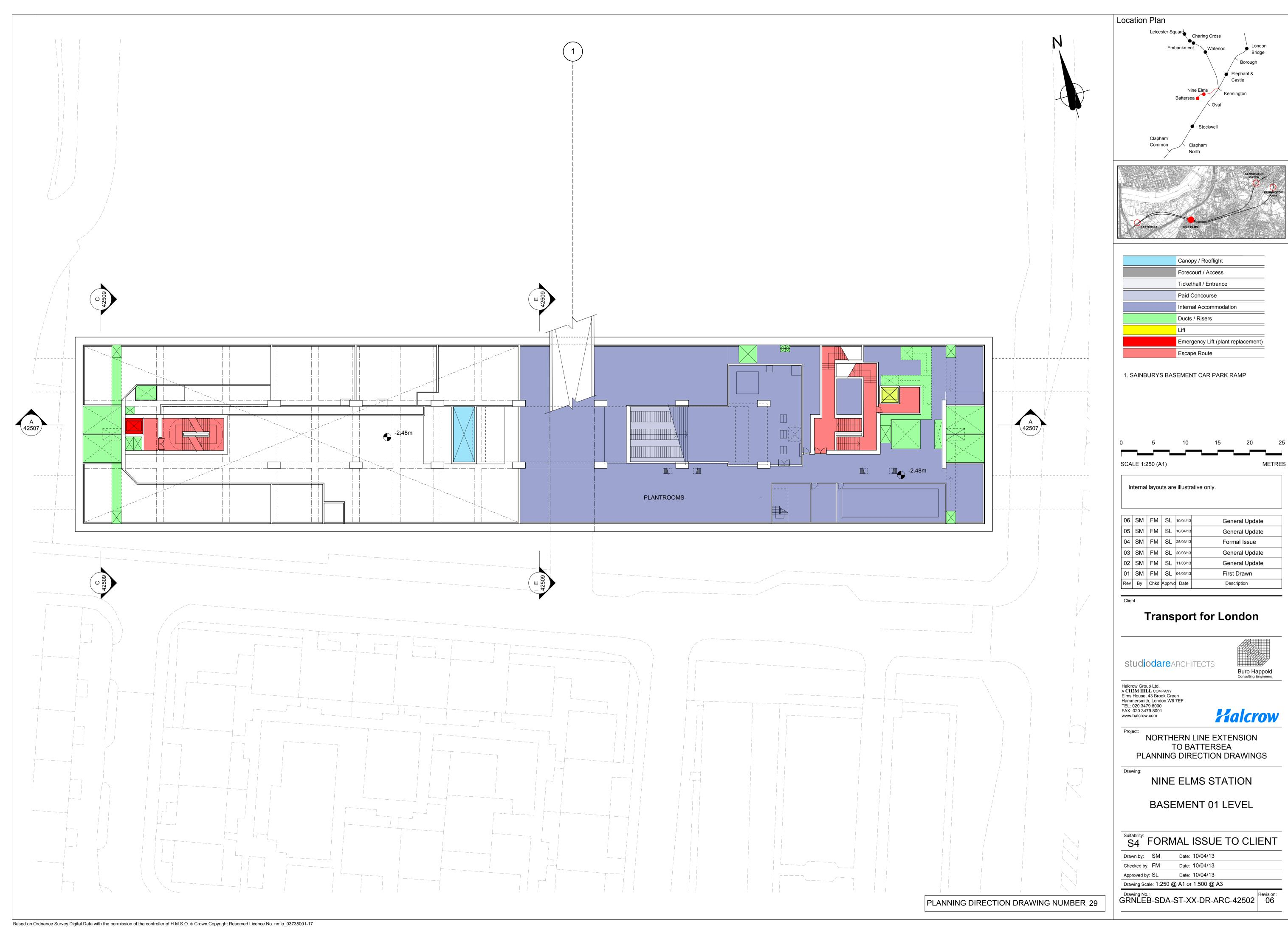
Suitability:	FOR	MAL I	SSUE TO CLIENT
Drawn by:	LB	Date:	18/02/13
Checked by:	PR	Date:	19/02/13
Approved by:	НА	Date:	19/02/13
Drawing Scale	1.250/	<b>∂</b> ∆1 1.500	

1453-BA-G710-P-00




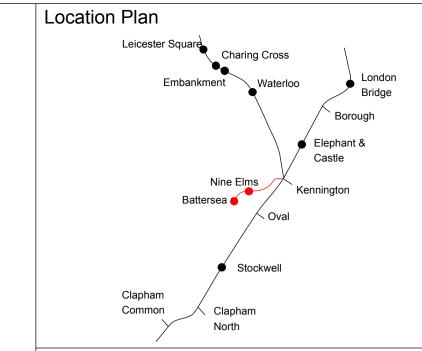
Based on Ordnance Survey Digital Data with the permission of the controller of H.M.S.O. © Crown Copyright Reserved Licence No. nmlo\_03735001-17

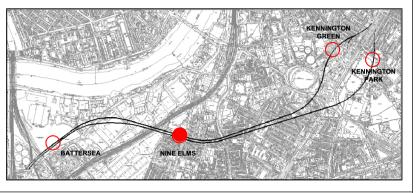
Drawing file path & name-User and Plot Date :




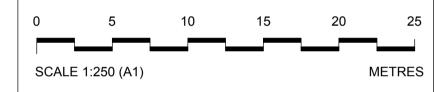
Drawing file path & name-User and Plot Date :











05	SM	FM	SL	10/04/13	General Update
04	SM	FM	SL	25/03/13	Formal Issue
03	SM	FM	SL	20/03/13	General Update
02	SM	FM	SL	11/03/13	General Update
01	SM	FM	SL	04/03/13	First Drawn
Rev	Ву	Chkd	Apprvd	Date	Description

Clien

#### **Transport for London**

**studiodare**ARCHITECTS



Halcrow Group Ltd.
A CH2M HILL COMPANY
Elms House, 43 Brook Green
Hammersmith, London W6 7EF
TEL: 020 3479 8000
FAX: 020 3479 8001
www.halcrow.com

**Figicity** 

Buro Happold Consulting Engineers

NORTHERN LINE EXTENSION
TO BATTERSEA
PLANNING DIRECTION DRAWINGS

Drawing:

NINE ELMS STATION

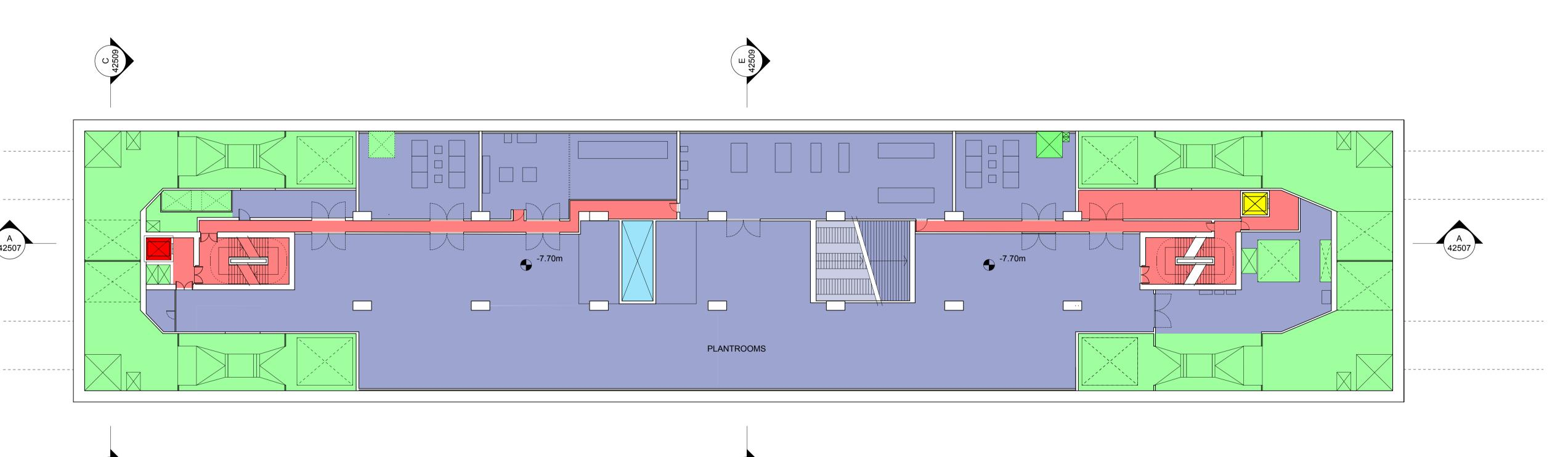
BASEMENT 02 LEVEL


Suitability:	FORMAL	ISSUE	TO CI	IFN
<b>S</b> 4	IONIVIAL	ISSUL	I O OL	-11-11

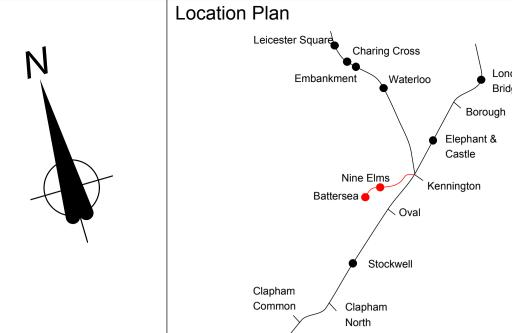
١	•	D	•			<b>D</b>
		Drawing Scal	e: 1:250 @	A1 or	1:500 @ A3	
		Approved by:	SL	Date:	10/04/13	
		Checked by:	FM	Date:	10/04/13	
		Drawn by:	SM	Date:	10/04/13	

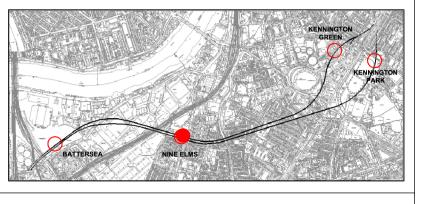
GRNLEB-SDA-ST-XX-DR-ARC-42503 Revision: 05

PLANNING DIRECTION DRAWING NUMBER 30









Canopy / Rooflight
Forecourt / Access
Tickethall / Entrance
Paid Concourse
Internal Accommodation
Ducts / Risers
Lift
Emergency Lift (plant replacement)
Escape Route



05	SM	FM	SL	10/04/13	General Update
04	SM	FM	SL	25/03/13	Formal Issue
03	SM	FM	SL	20/03/13	General Update
02	SM	FM	SL	11/03/13	General Update
01	SM	FM	SL	04/03/13	First Drawn
Rev	Ву	Chkd	Apprvd	Date	Description

#### Transport for London

**studiodare**ARCHITECTS



Halcrow Group Ltd.
A CH2M HILL COMPANY
Elms House, 43 Brook Green
Hammersmith, London W6 7EF
TEL: 020 3479 8000
FAX: 020 3479 8001
www.halcrow.com

NORTHERN LINE EXTENSION TO BATTERSEA PLANNING DIRECTION DRAWINGS

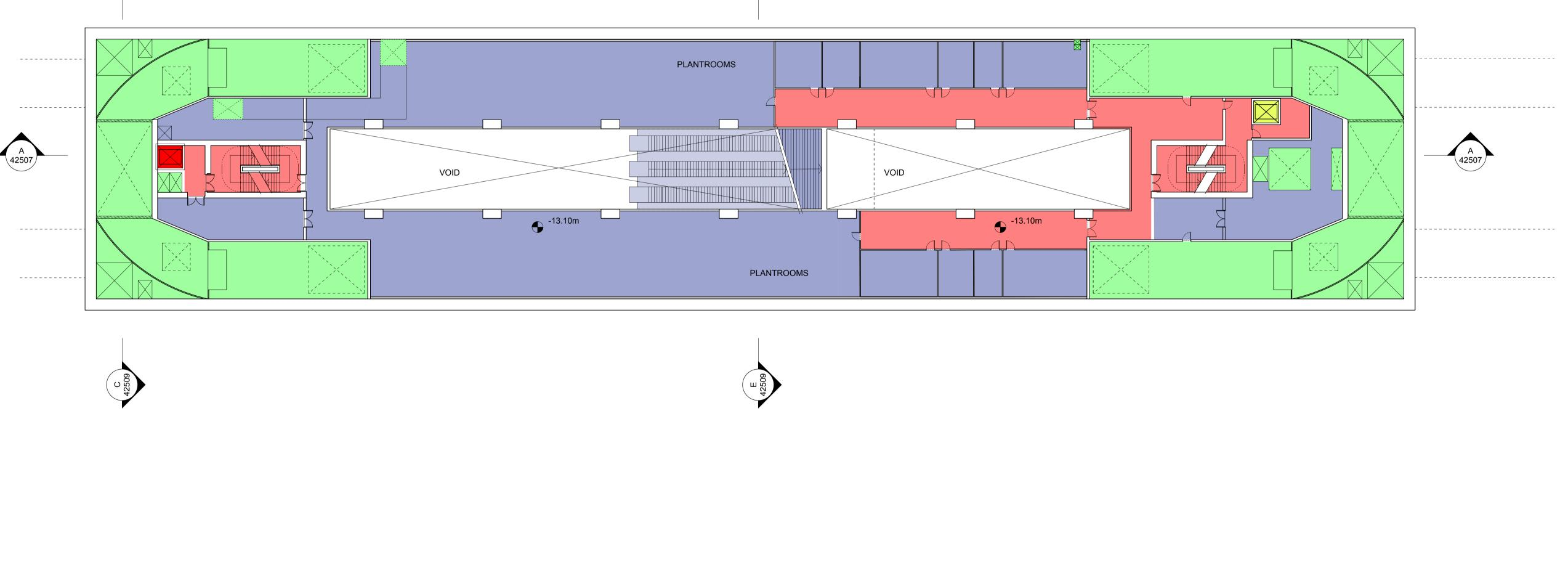
NINE ELMS STATION

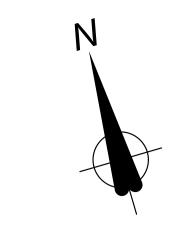
BASEMENT 03 LEVEL

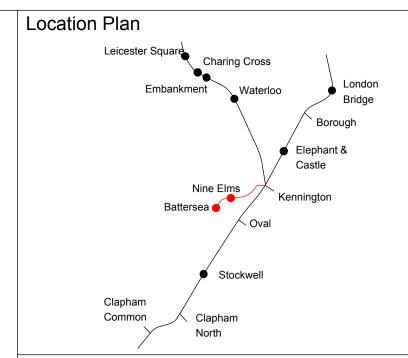
Suitability: S4	FOF	RMAL	ISSUE	TO CI	LIEN
Drawn by:	SM	Date:	10/04/13		

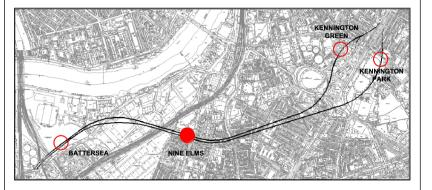
Drawn by:	SM	Date:	10/04/13
Checked by:	FM	Date:	10/04/13
Approved by:	SL	Date:	10/04/13
Drawing Scal	e: 1:250 @	A1 or	1:500 @ A3

Drawing No.:
GRNLEB-SDA-ST-XX-DR-ARC-42504
Revision:
05

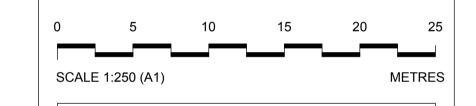








Canopy / Rooflight
Forecourt / Access
Tickethall / Entrance
Paid Concourse
Internal Accommodation
Ducts / Risers
Lift
Emergency Lift (plant replacement)
Escape Route



05	SM	FM	SL	10/04/13	General Update
04	SM	FM	SL	25/03/13	Formal Issue
03	SM	FM	SL	20/03/13	General Update
02	SM	FM	SL	11/03/13	General Update
01	SM	FM	SL	04/03/13	First Drawn
Rev	Ву	Chkd	Apprvd	Date	Description

#### **Transport for London**

**studiodare**ARCHITECTS



Buro Happold Consulting Engineers

NORTHERN LINE EXTENSION TO BATTERSEA PLANNING DIRECTION DRAWINGS

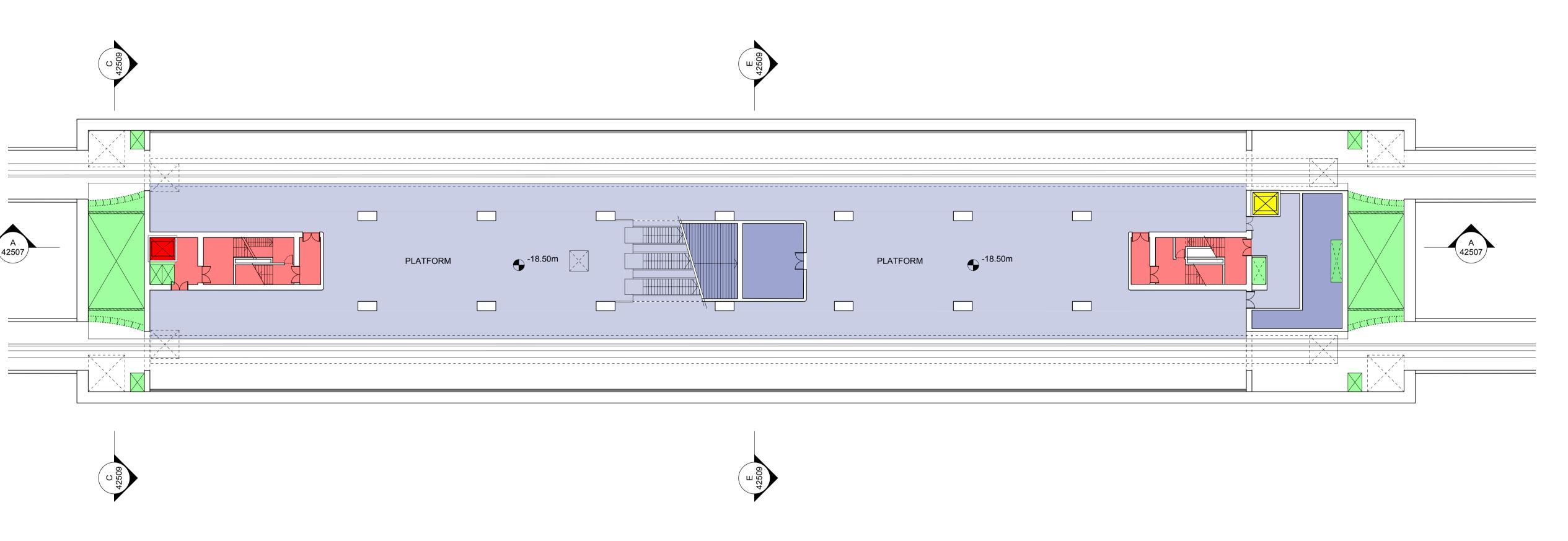
NINE ELMS STATION

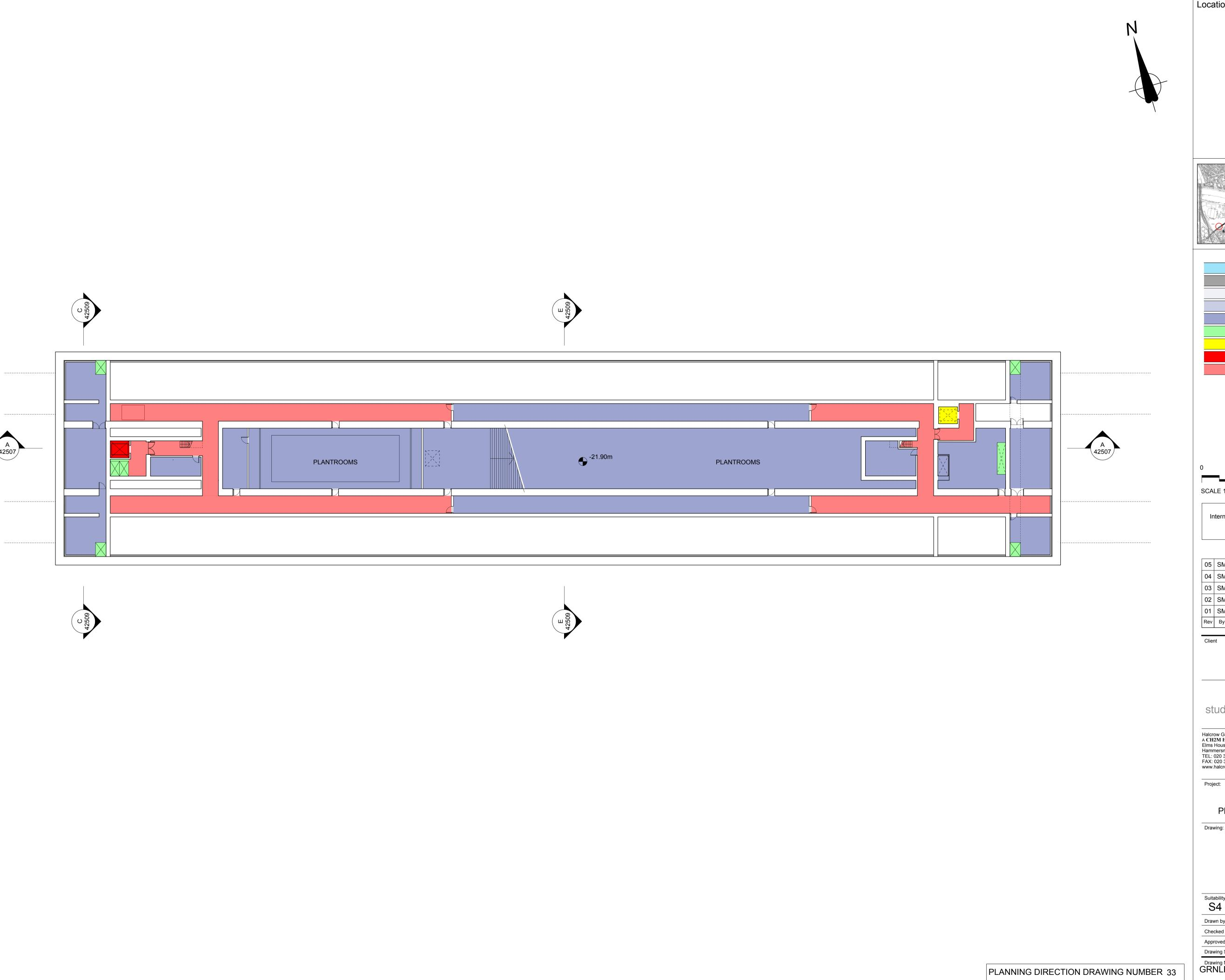
PLATFORM 04 LEVEL

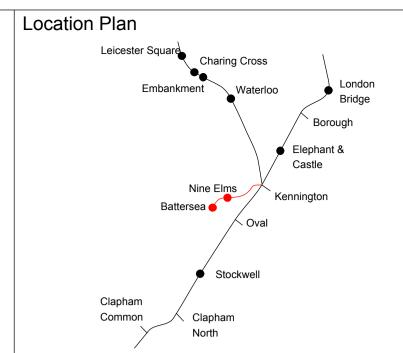
S4	FORMAL	ISSUE	ГО	CLIEN
----	--------	-------	----	-------

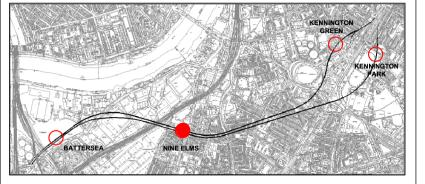
Drawn by:	SM	Date:	10/04/13
Checked by:	FM	Date:	10/04/13
Approved by:	SL	Date:	10/04/13
Drawing Scal	e: 1:250 @	A1 or	1:500 @ A3

Drawing No.:
GRNLEB-SDA-ST-XX-DR-ARC-42505 Revision:
05

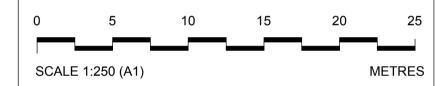








Canopy / Rooflight
Forecourt / Access
Tickethall / Entrance
Paid Concourse
Internal Accommodation
Ducts / Risers
Lift
Emergency Lift (plant replacement)
Escape Route



	05	SM	FM	SL	10/04/13	General Update
	04	SM	FM	SL	25/03/13	Formal Issue
	03	SM	FM	SL	20/03/13	General Update
	02	SM	FM	SL	11/03/13	General Update
	01	SM	FM	SL	04/03/13	First Drawn
F	Rev	Ву	Chkd	Apprvd	Date	Description

### **Transport for London**

**studiodare**ARCHITECTS



Halcrow Group Ltd.
A CH2M HILL COMPANY
Elms House, 43 Brook Green
Hammersmith, London W6 7EF
TEL: 020 3479 8000
FAX: 020 3479 8001
www.halcrow.com

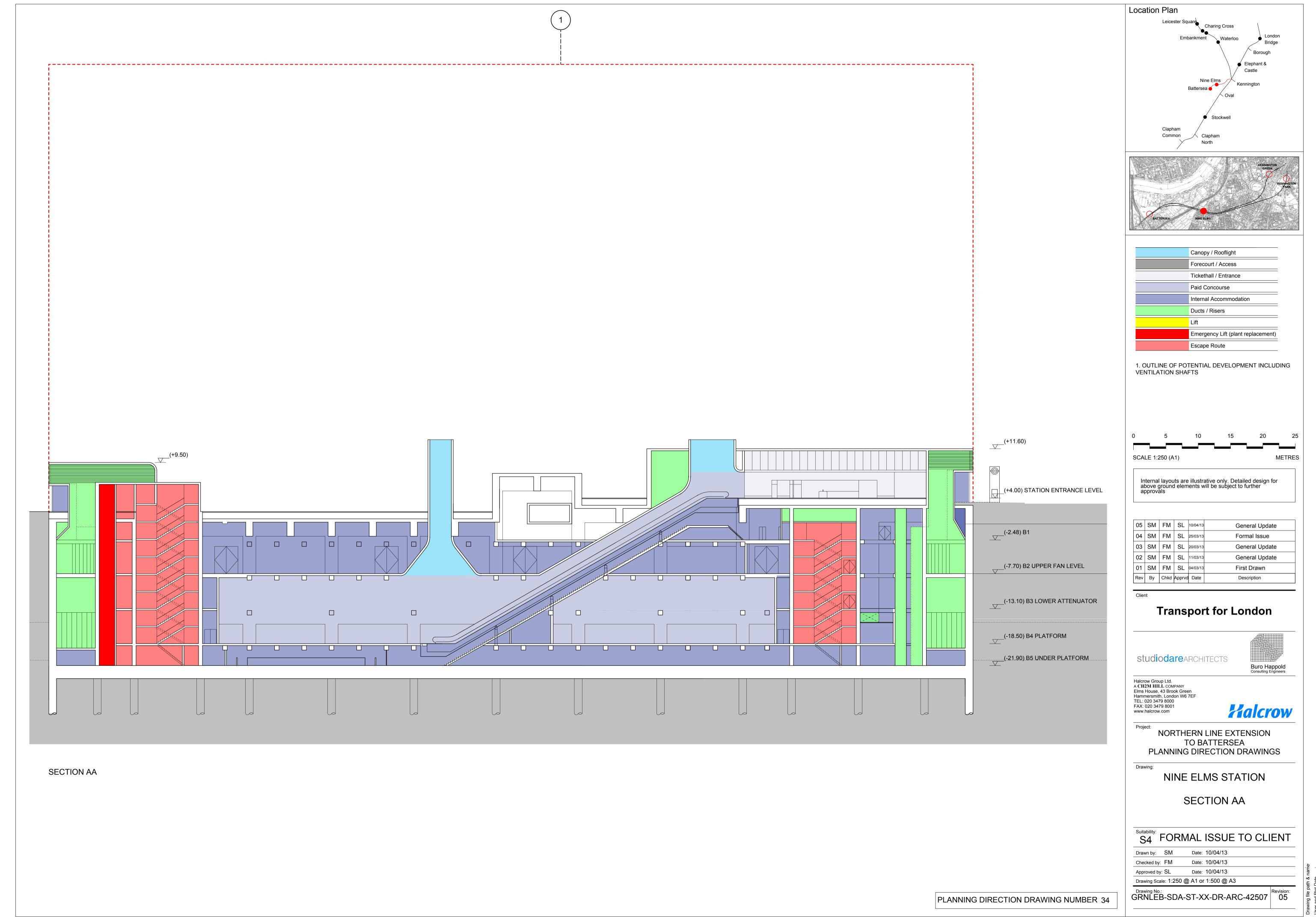
NORTHERN LINE EXTENSION TO BATTERSEA
PLANNING DIRECTION DRAWINGS

NINE ELMS STATION

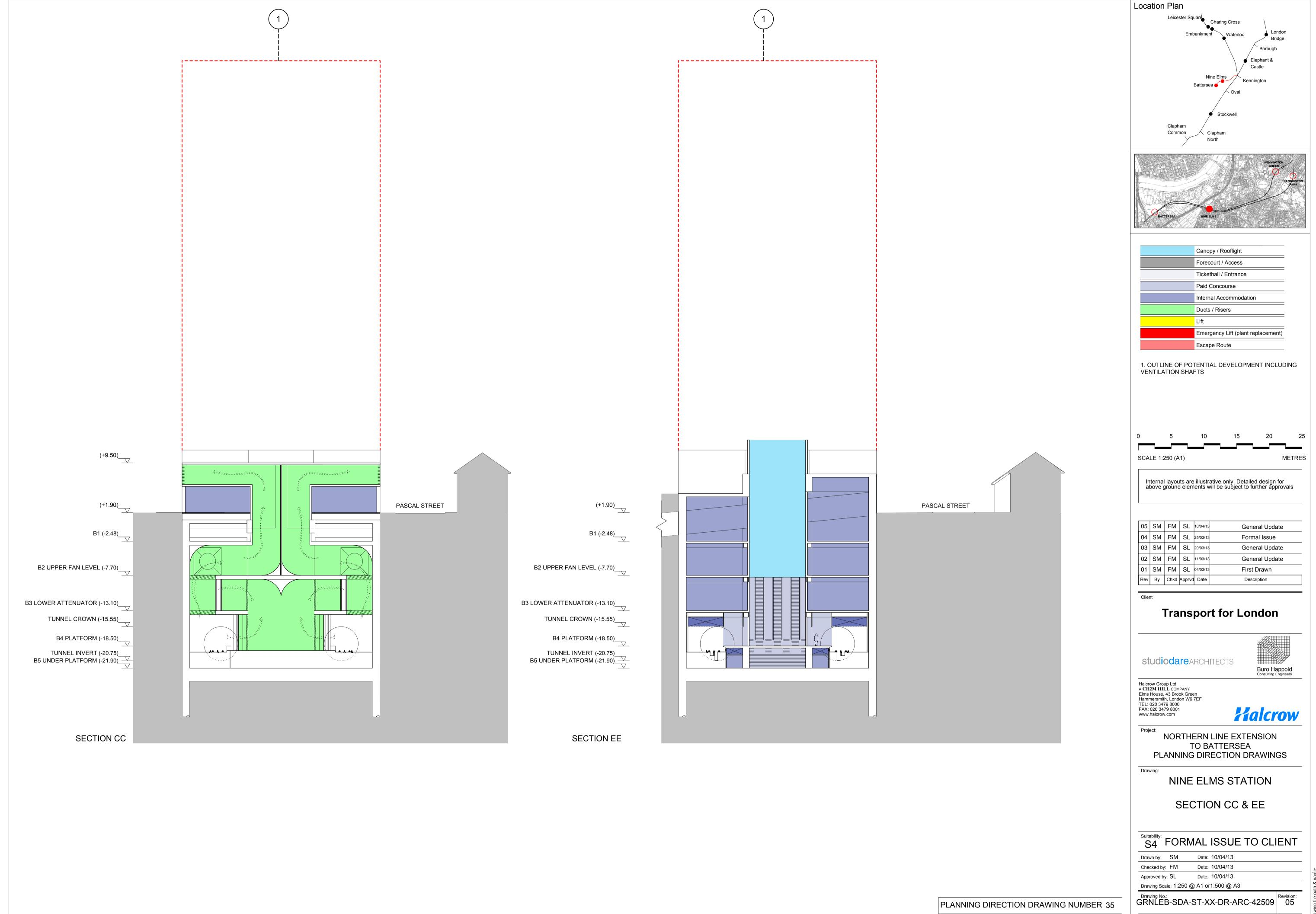
BASEMENT 05 LEVEL

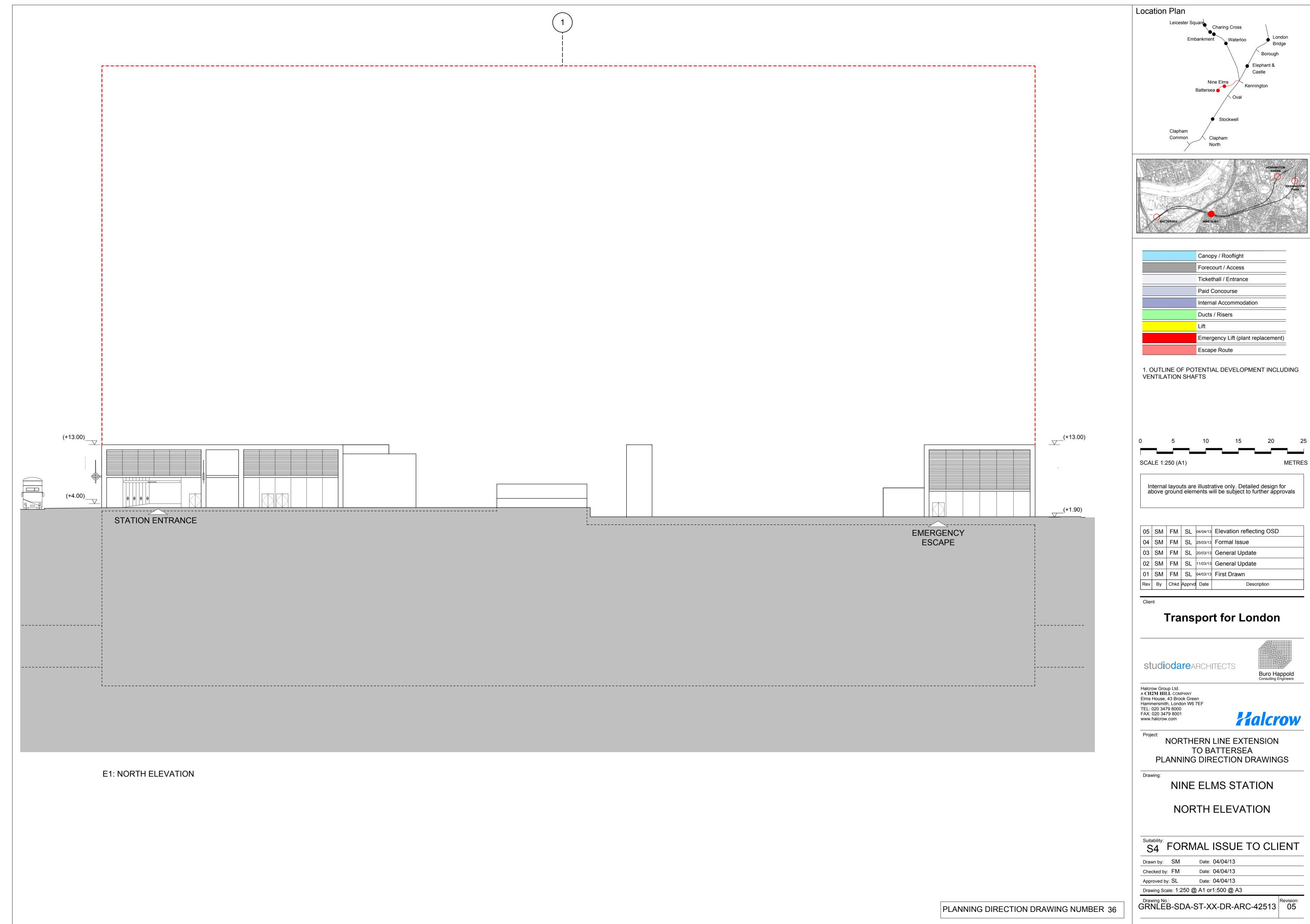
Suitability:				
C۱	FORMAL	ISSUF :	TO CLIEN	ľ

Drawn by:	SM	Date:	10/04/13
Checked by:	FM	Date:	10/04/13
Approved by:	SL	Date:	10/04/13
Drawing Scal	1:500 @ A3		



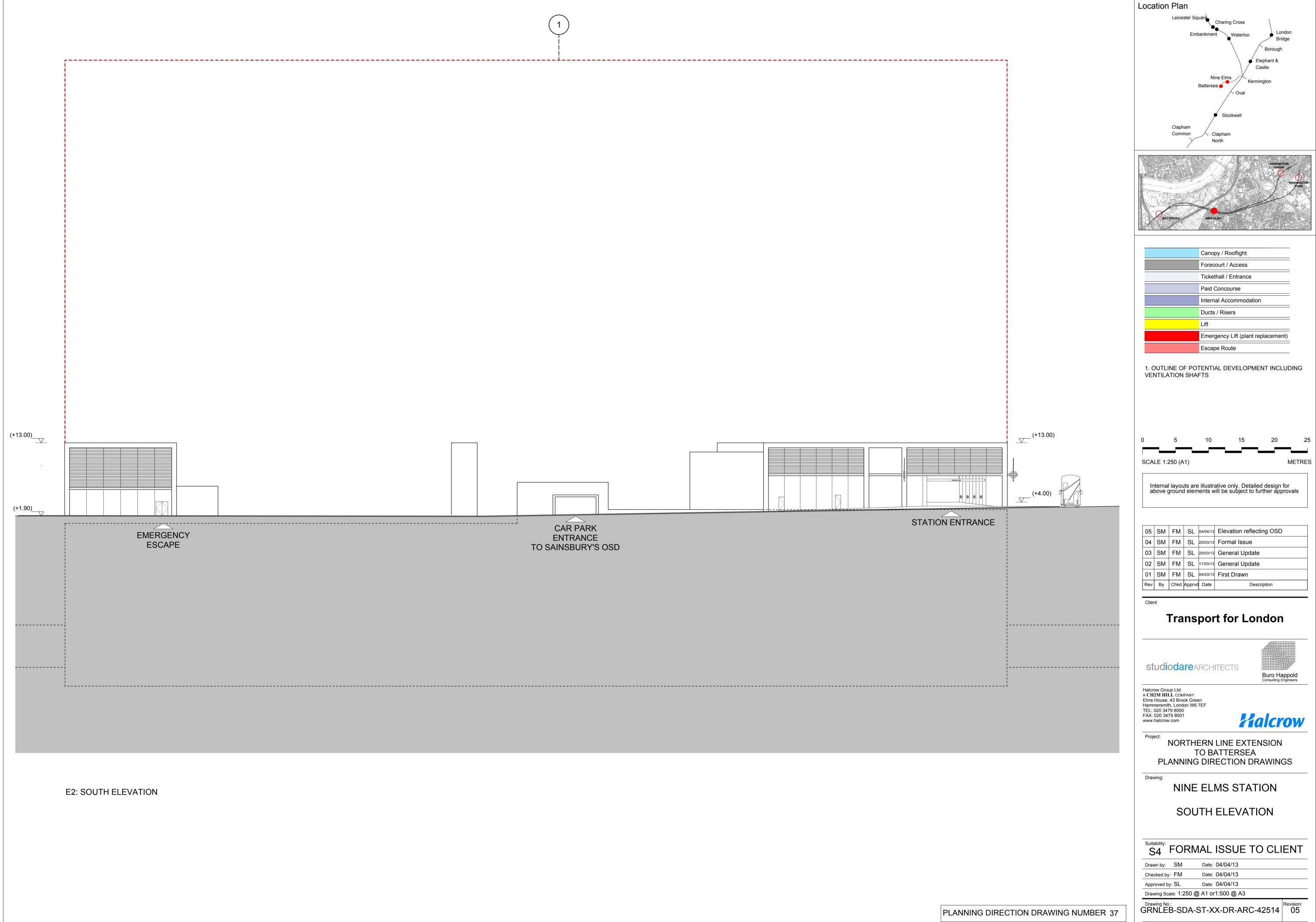
Based on Ordnance Survey Digital Data with the permission of the controller of H.M.S.O. © Crown Copyright Reserved Licence No. nmlo\_03735001-17



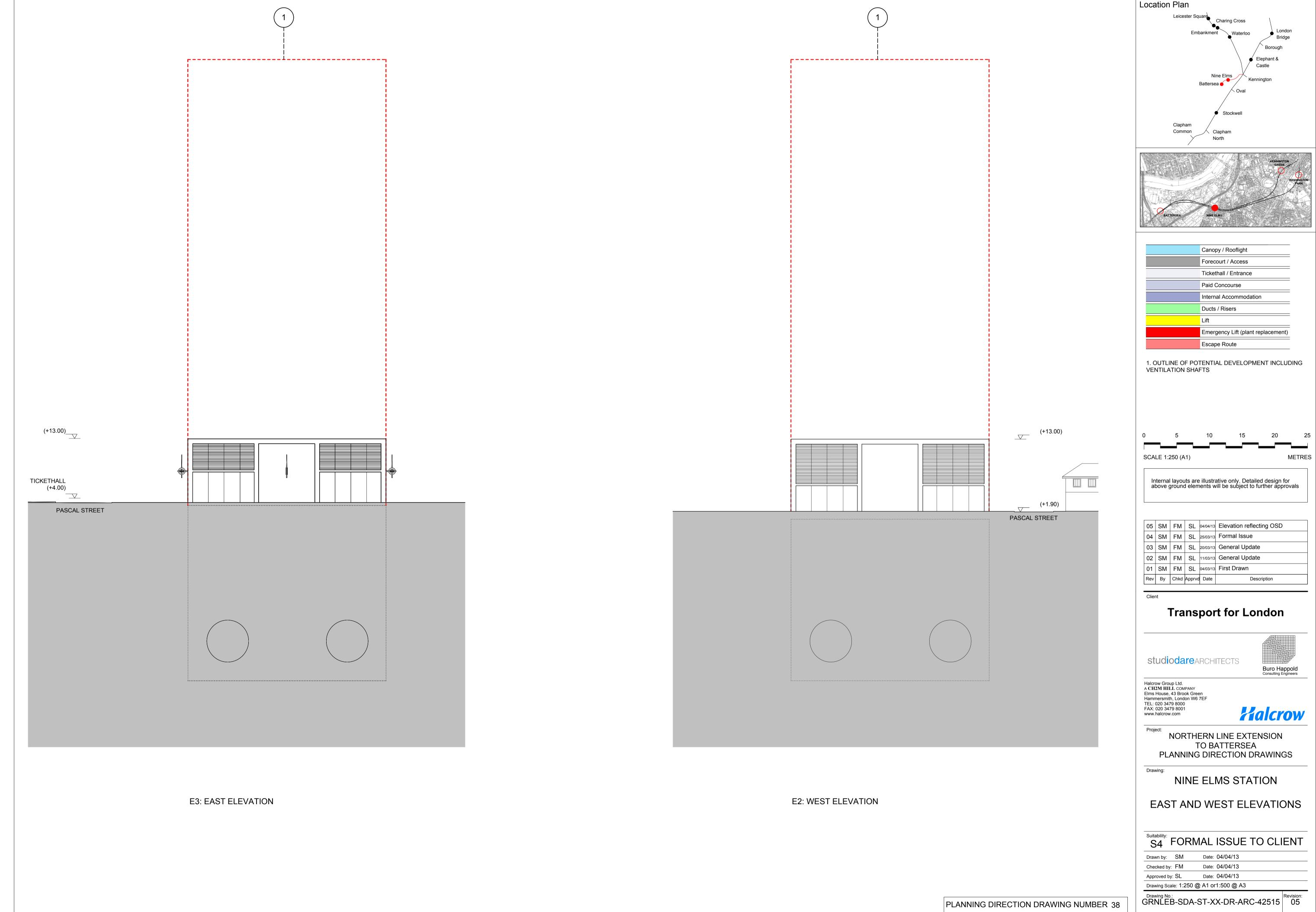


Based on Ordnance Survey Digital Data with the permission of the controller of H.M.S.O. © Crown Copyright Reserved Licence No. nmlo\_03735001-17

Drawing file path & name-User and Plot Date :




Drawing file path & name
User and Plot Date :

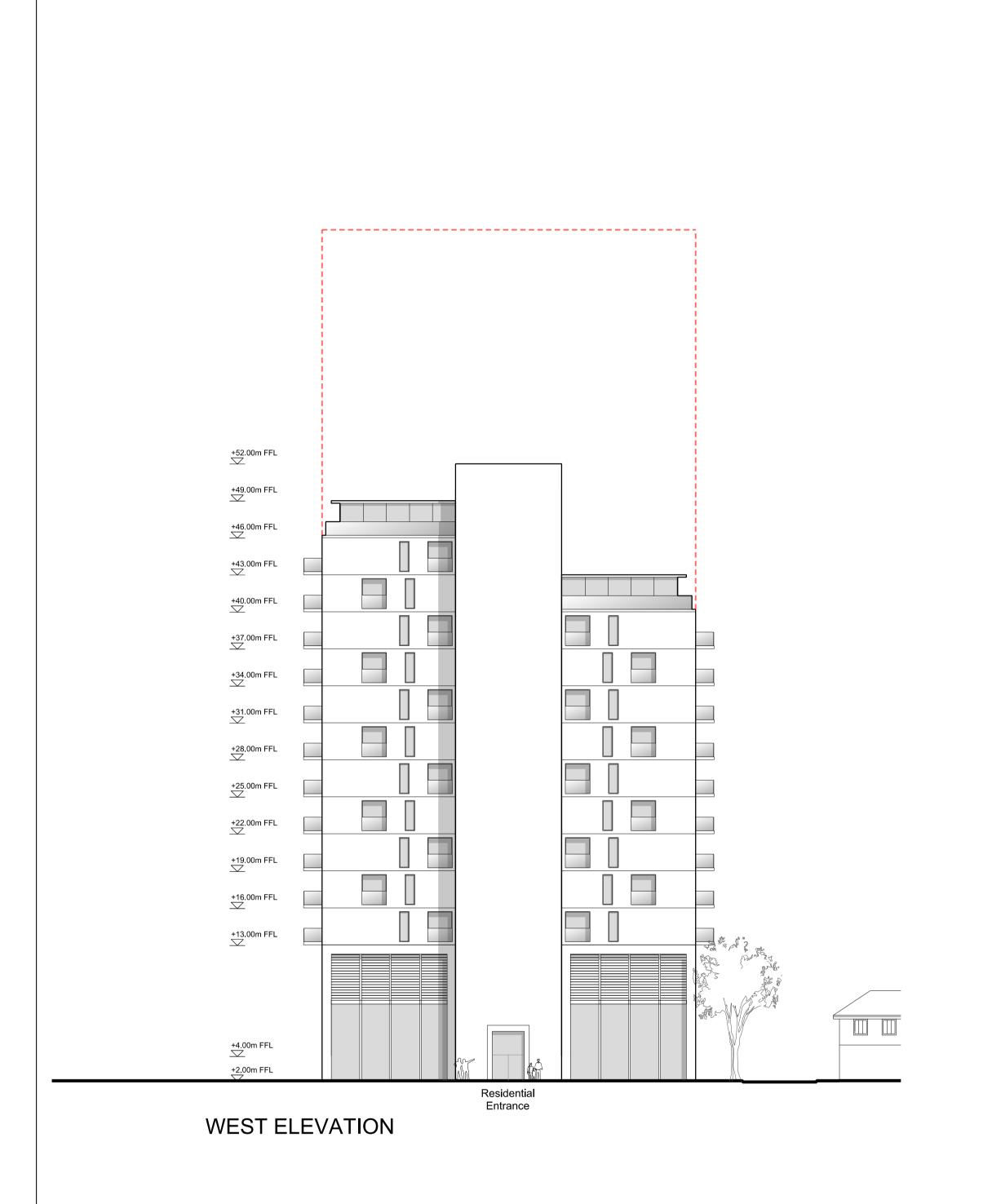


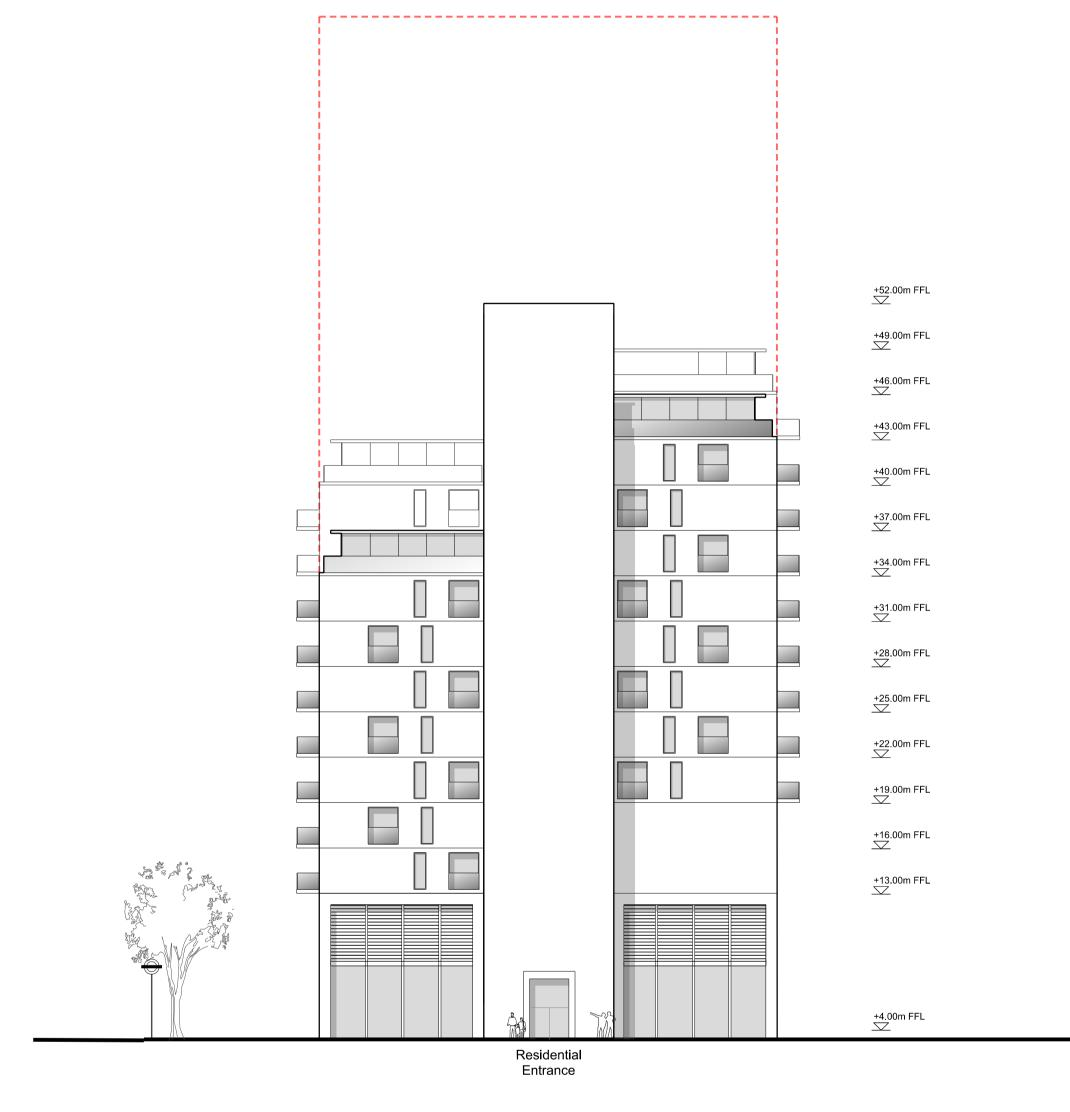
Drawing file path & name-



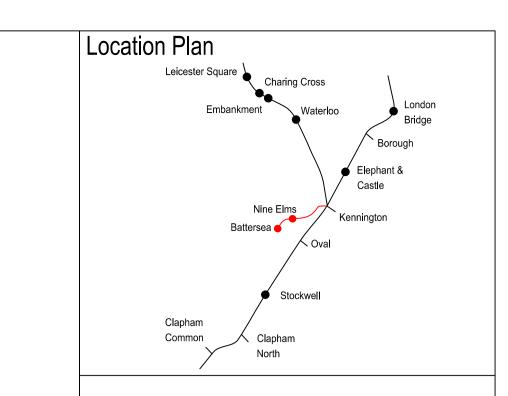








EAST ELEVATION



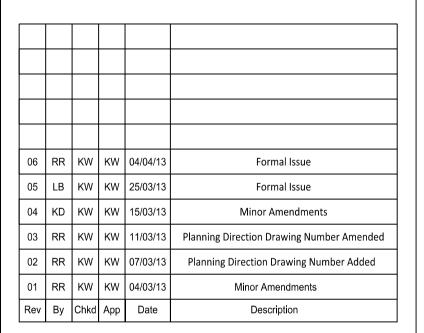
0 5 10 15 20 25

SCALE 1:250 (A1)
SCALE 1:500 (A3)

METRES

This drawing is illustrative only.
Detailed design will be subject to further approvals.

outline of potential development including ventilation shafts



Clie

Transport for London

## JOHN MCASLAN + PARTNERS

**studiodare**ARCHITECTS



Halcrow Group Ltd.
A CH2M HILL COMPANY
Elms House, 43 Brook Green
Hammersmith, London W6 7EF
TEL: 020 3479 8000
FAX: 020 3479 8001
www.halcrow.com

Halcrow

NORTHERN LINE EXTENSION
TO BATTERSEA
PLANNING DIRECTION DRAWINGS

Drawing:

NINE ELMS

WEST AND EAST ELEVATIONS WITH ILLUSTRATIVE OSD

Suitability:
S4 FORMAL ISSUE TO CLIENT

 Drawn by:
 RR
 Date:
 19/02/13

 Checked by:
 KW
 Date:
 19/02/13

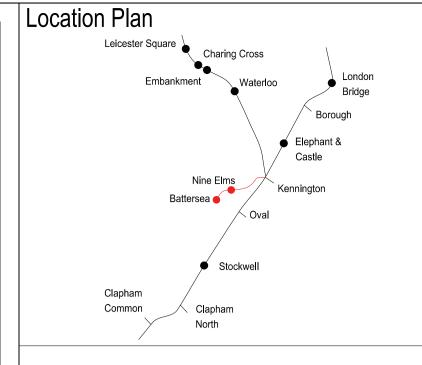
 Approved by:
 HA
 Date:
 19/02/13

 Drawing Scale:
 1:250 @ A1 or 1:500 @ A3

Drawing No.: 1453-NE-F000-E-03

PLANNING DIRECTION DRAWING NUMBER 41





SCALE 1:250 (A1) SCALE 1:500 (A3)

This drawing is illustrative only. Detailed design will be subject to further approvals.



08 YT KW HA 27/03/13 Formal issue to client  07 YT KW HA 25/03/13 Formal issue  06 YT KW HA 21/03/13 Minor amendments  05 YT KW HA 14/03/13 Minor amendments  04 YT KW HA 11/03/13 Planning direction drawing number amended  03 YT KW HA 07/03/13 Planning direction drawing number added  02 YT KW HA 04/03/13 Engineering changes and minor amendments  01 YT KW HA 27/02/13 Draft  00 YT KW HA 19/02/13 Draft  Rev By Chkd App Date Description						
07 YT KW HA 25/03/13 Formal issue 06 YT KW HA 21/03/13 Minor amendments 05 YT KW HA 14/03/13 Minor amendments 04 YT KW HA 11/03/13 Planning direction drawing number amended 03 YT KW HA 07/03/13 Planning direction drawing number added 02 YT KW HA 04/03/13 Engineering changes and minor amendments 01 YT KW HA 27/02/13 Draft 00 YT KW HA 19/02/13 Draft						
06 YT KW HA 21/03/13 Minor amendments 05 YT KW HA 14/03/13 Minor amendments 04 YT KW HA 11/03/13 Planning direction drawing number amended 03 YT KW HA 07/03/13 Planning direction drawing number added 02 YT KW HA 04/03/13 Engineering changes and minor amendments 01 YT KW HA 27/02/13 Draft 00 YT KW HA 19/02/13 Draft	08	ΥT	KW	НА	27/03/13	Formal issue to client
05 YT KW HA 14/03/13 Minor amendments  04 YT KW HA 11/03/13 Planning direction drawing number amended  03 YT KW HA 07/03/13 Planning direction drawing number added  02 YT KW HA 04/03/13 Engineering changes and minor amendments  01 YT KW HA 27/02/13 Draft  00 YT KW HA 19/02/13 Draft	07	ΥT	KW	Ħ	25/03/13	Formal issue
04 YT KW HA 11/03/13 Planning direction drawing number amended 03 YT KW HA 07/03/13 Planning direction drawing number added 02 YT KW HA 04/03/13 Engineering changes and minor amendments 01 YT KW HA 27/02/13 Draft 00 YT KW HA 19/02/13 Draft	06	ΥT	KW	НА	21/03/13	Minor amendments
03 YT KW HA 07/03/13 Planning direction drawing number added 02 YT KW HA 04/03/13 Engineering changes and minor amendments 01 YT KW HA 27/02/13 Draft 00 YT KW HA 19/02/13 Draft	05	ΥT	KW	НА	14/03/13	Minor amendments
02 YT KW HA 04/03/13 Engineering changes and minor amendments 01 YT KW HA 27/02/13 Draft 00 YT KW HA 19/02/13 Draft	04	ΥT	KW	НА	11/03/13	Planning direction drawing number amended
01 YT KW HA 27/02/13 Draft  00 YT KW HA 19/02/13 Draft	03	ΥT	KW	НА	07/03/13	Planning direction drawing number added
00 YT KW HA 19/02/13 Draft	02	ΥT	KW	НА	04/03/13	Engineering changes and minor amendments
	01	ΥT	KW	НА	27/02/13	Draft
Rev By Chkd App Date Description	00	ΥT	KW	НА	19/02/13	Draft
	Rev	Ву	Chkd	Арр	Date	Description

**Transport for London** 

## JOHN MCASLAN + PARTNERS

**studiodare**ARCHITECTS



Halcrow Group Ltd.
A CH2M HILL COMPANY
Elms House, 43 Brook Green
Hammersmith, London W6 7EF
TEL: 020 3479 8000
FAX: 020 3479 8001
www.halcrow.com

**Halcrow** 

NORTHERN LINE EXTENSION
TO BATTERSEA
PLANNING DIRECTION DRAWINGS

NINE ELMS STATION PROPOSED

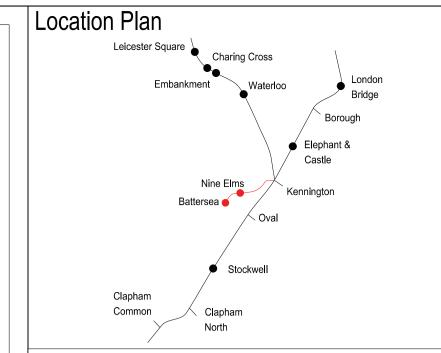
Landscape Masterplan

ability: 34	FORM	MAL ISSUE TO CLIENT	
	ΚD	D-t-: 06/02/12	

Drawn by:	KD	Date:	06/02/13	
Checked by:	KW	Date:	06/02/13	
Approved by:	НА	Date:	06/02/13	
Drawing Scale	: 1:250 @ <i>P</i>	\1 or 1:	500 @ A3	
Drawing No.:				Revision:

1453-NE-G710-P-00





SCALE 1:500(A1) SCALE 1:1000(A3)

This drawing is illustrative only. Detailed design will be subject to further approvals.



	09	ΥT	KW	НА	27/03/13	Formal issue to client
	08	ΥT	KW	НА	25/03/13	Formal issue
	07	ΥT	KW	Η	21/03/13	Minor amendments
	06	ΥT	KW	Ā	18/03/13	Minor amendments
	05	ΥT	KW	НА	14/03/13	Minor amendments
	04	ΥT	KW	НА	11/03/13	Planning direction drawing number amended
	03	ΥT	KW	НА	07/03/13	Planning direction drawing number added
	02	ΥT	KW	НА	04/03/13	Engineering changes and minor amendments
	01	ΥT	KW	НА	27/02/13	Draft
	00	YT	KW	НА	19/02/13	Draft
	Rev	Ву	Chkd	Арр	Date	Description

**Transport for London** 

### JOHN MCASLAN + PARTNERS

**studiodare**ARCHITECTS



Halcrow Group Ltd.
A CH2M HILL COMPANY
Elms House, 43 Brook Green
Hammersmith, London W6 7EF
TEL: 020 3479 8000
FAX: 020 3479 8001
www.halcrow.com

**Halcrow** 

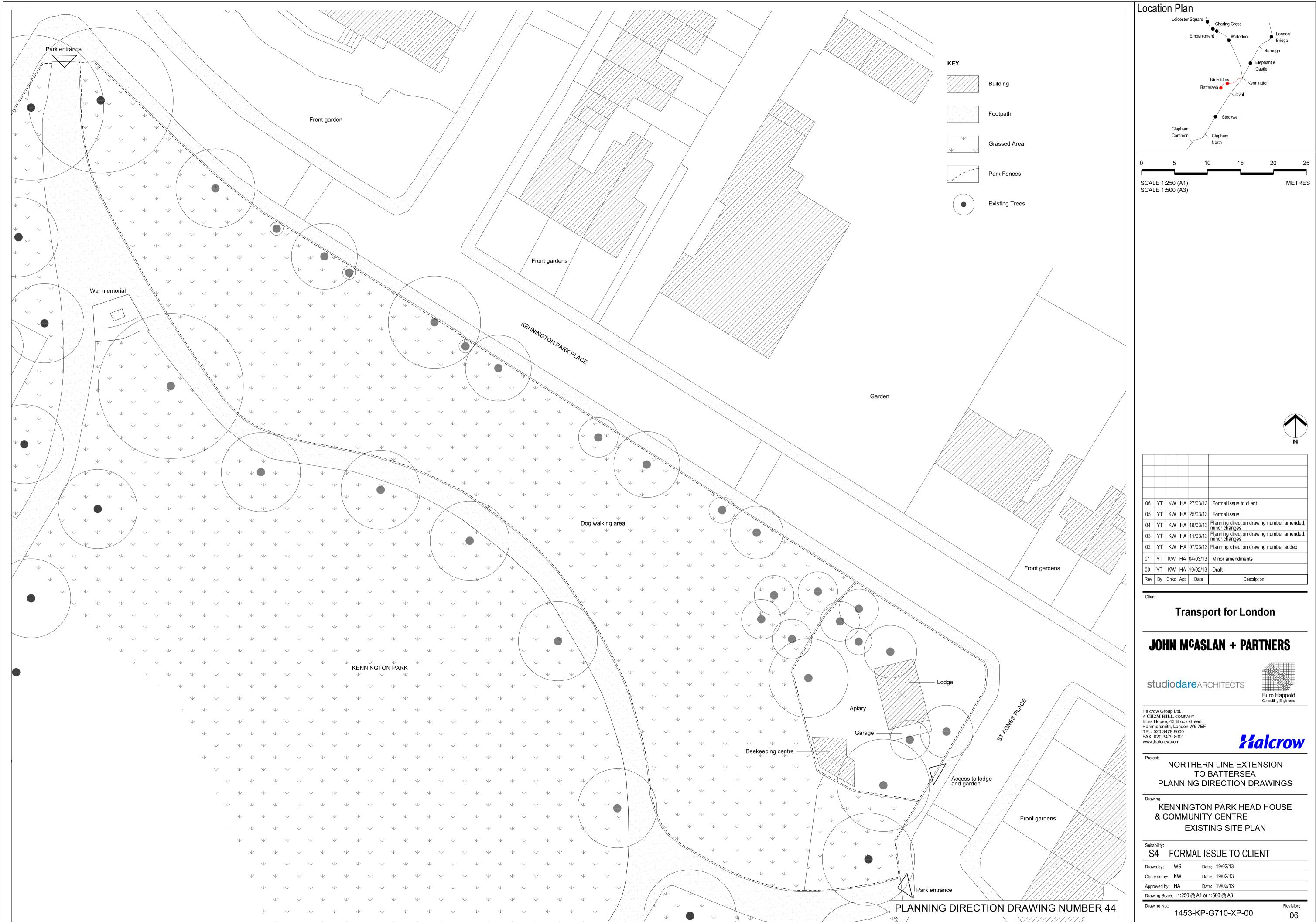
NORTHERN LINE EXTENSION TO BATTERSEA
PLANNING DIRECTION DRAWINGS

NINE ELMS STATION PROPOSED

CONTEXTUAL LANDSCAPE MASTERPLAN

Suitability:	FORMAL	_ ISS	SUE TO CLIENT
Drawn by:	KD	Date:	06/02/13
Checked by:	KW	Date:	06/02/13
Approved by:	НА	Date:	06/02/13
Drawing Scale	: 1:500@A1	, 1:100	0@A3

1453-NE-G710-P-01



rawing file path & name : -







PLANNING DIRECTION DRAWING NUMBER 45

ļ						
L	04	KD	KW	KW	25/03/13	Formal issue
	03	KD	KW	KW	15/03/13	Planning Direction Drawing Number Amended
	02	RR	KW	κw	11/03/13	Planning Direction Drawing Number Amended
	01	RR	KW	κw	07/03/13	Planning Direction Drawing Number Added

**Transport for London** 

Description

JOHN MCASLAN + PARTNERS

**studiodare**ARCHITECTS

Halcrow Group Ltd.
A CH2M HILL COMPANY
Elms House, 43 Brook Green
Hammersmith, London W6 7EF
TEL: 020 3479 8000
FAX: 020 3479 8001
www.halcrow.com

**Halcrow** 

Buro Happold Consulting Engineers

NORTHERN LINE EXTENSION TO BATTERSEA PLANNING DIRECTION DRAWINGS

KENNINGTON PARK HEAD HOUSE & COMMUNITY CENTRE EXISTING LODGE ELEVATIONS

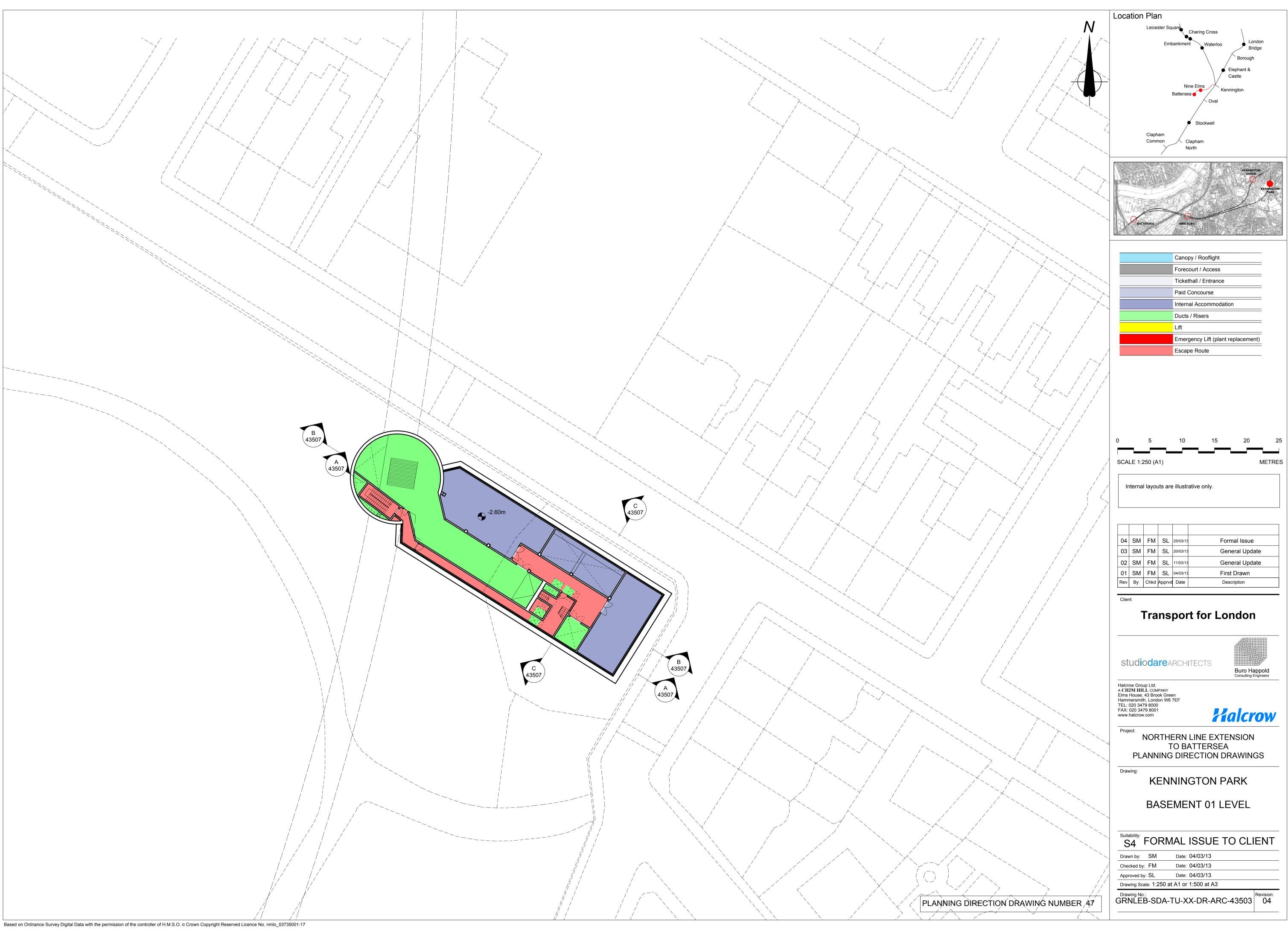
Suitability:	FOF	RMAL ISSUE TO CLIENT	
Drawn by:	RR	Date: 08/03/13	
Checked by:	KW	Date: 08/03/13	

Date: 08/03/13 Drawing Scale: 1:100 @ A1 or 1:200 @ A3 Drawing No.:

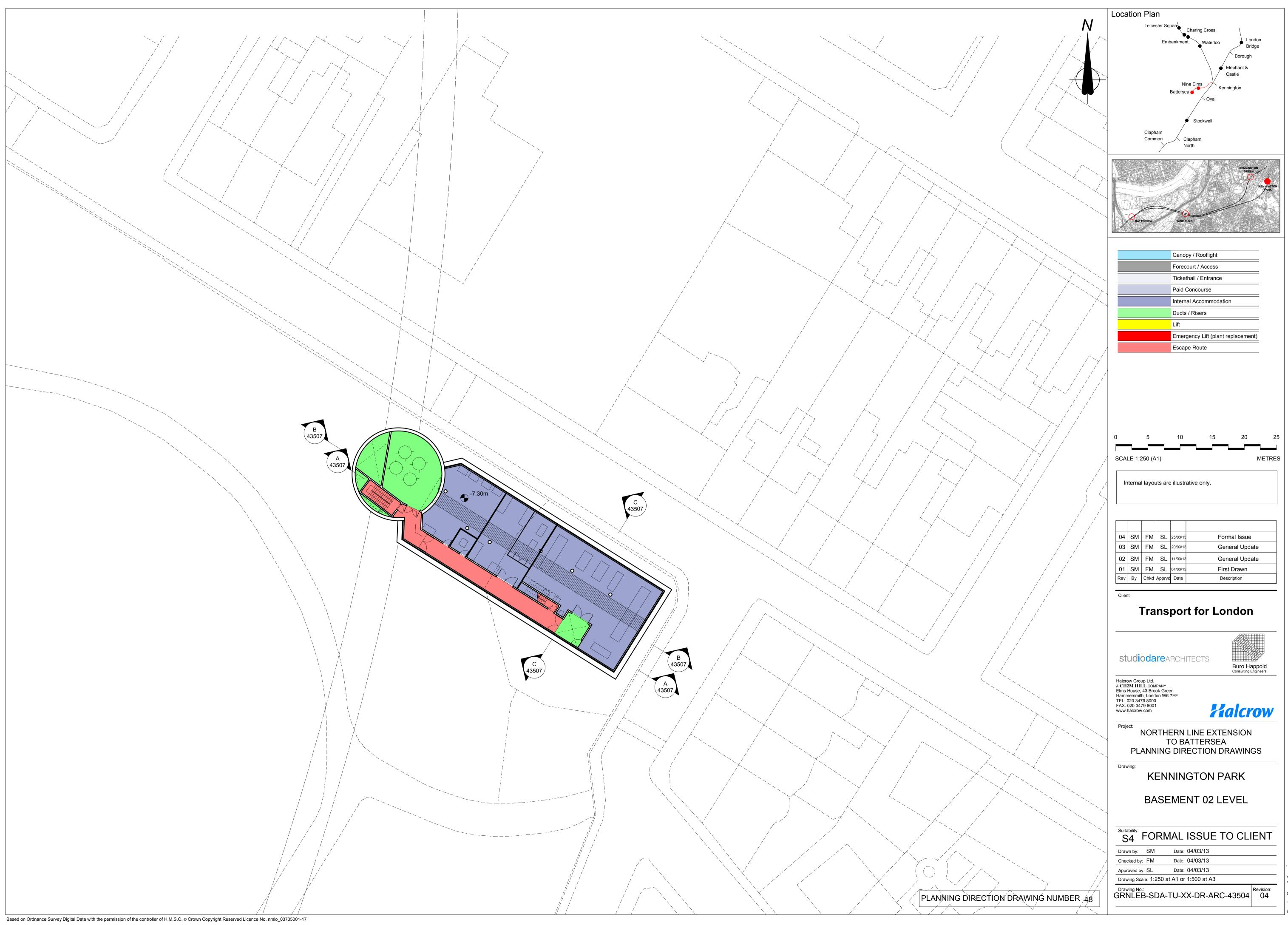
1453-KP-F000-XE-01



Drawing file path & name : - - User and Plot Date : .

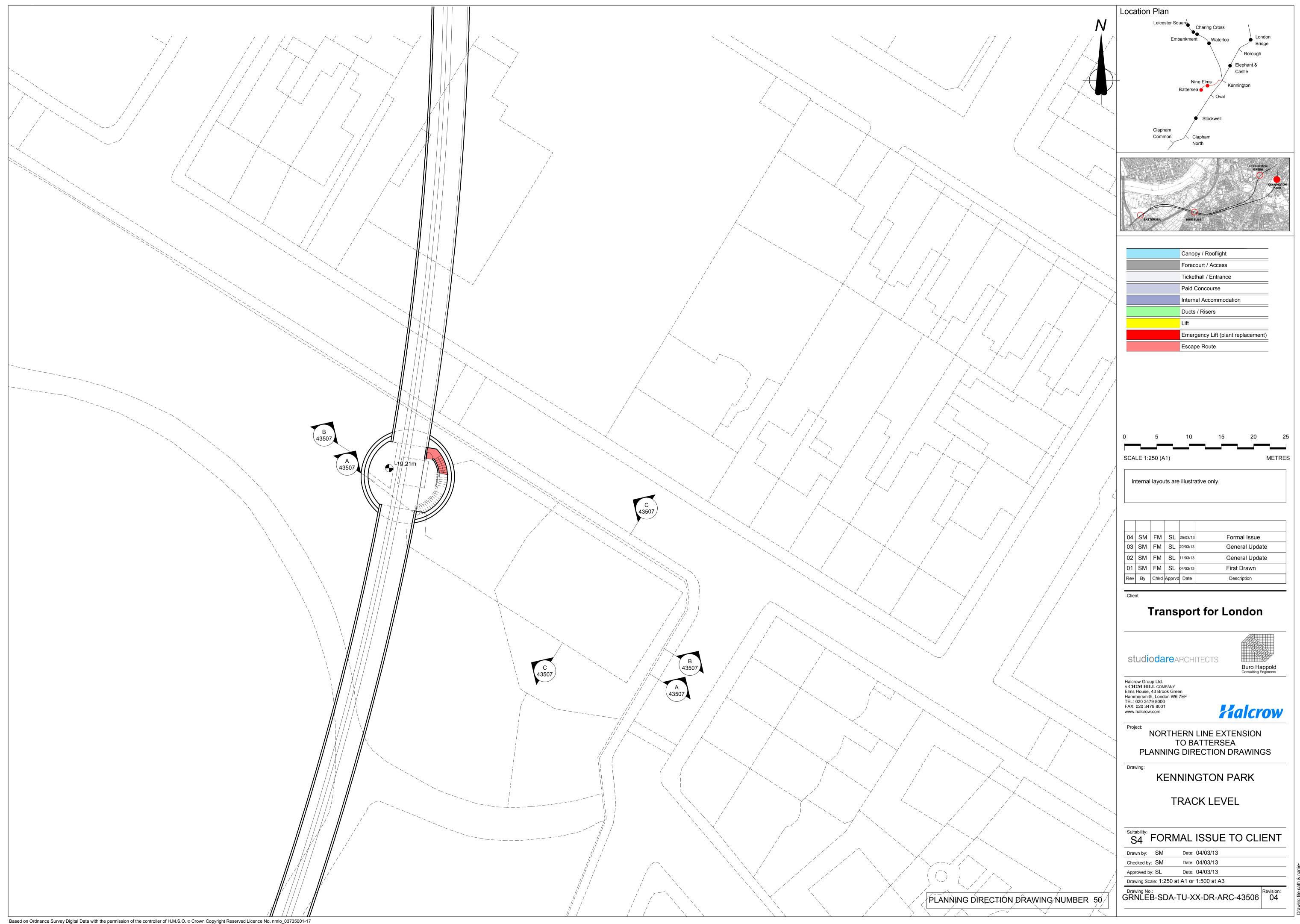


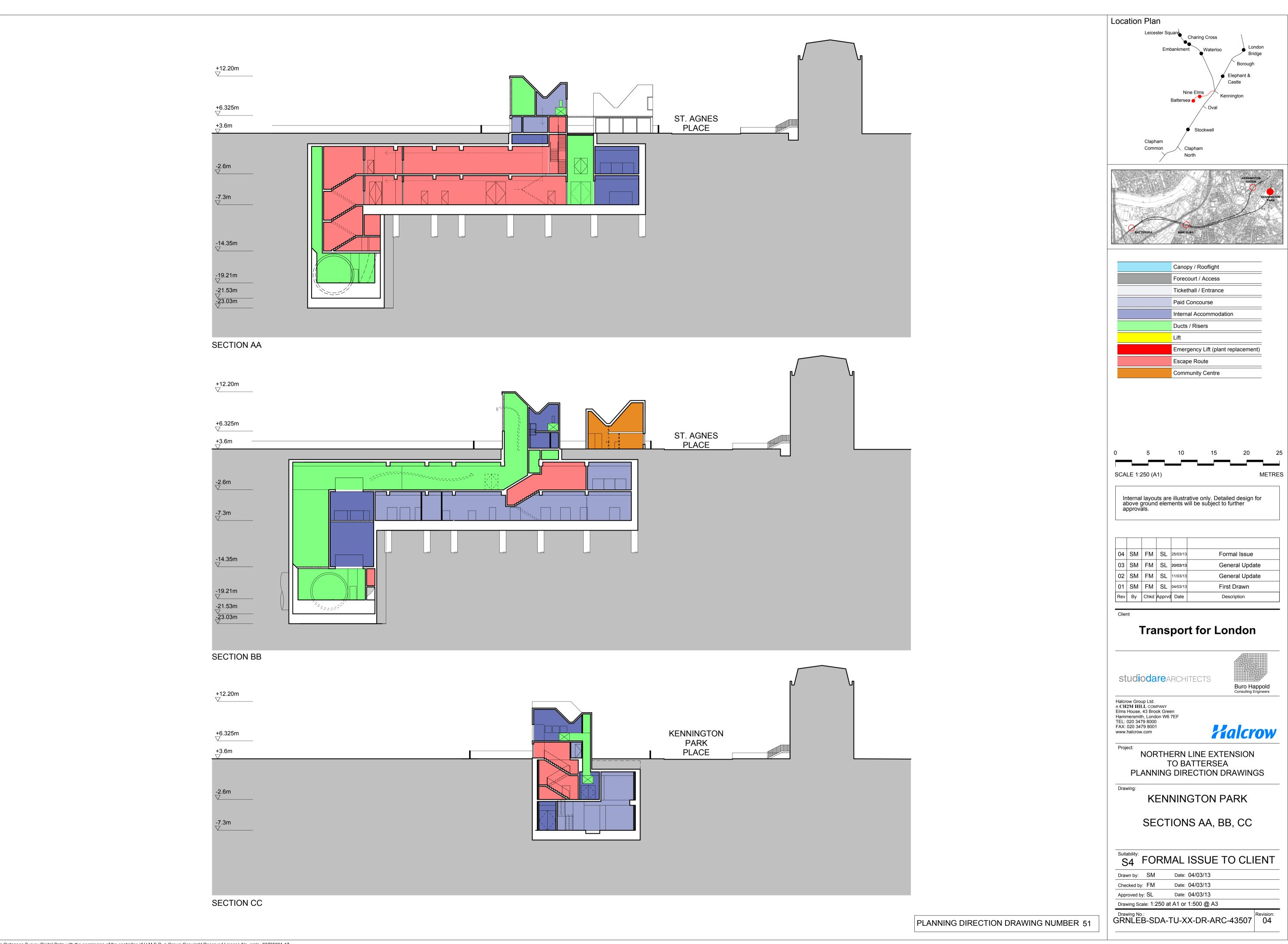
Drawing file path & name-User and Plot Date :



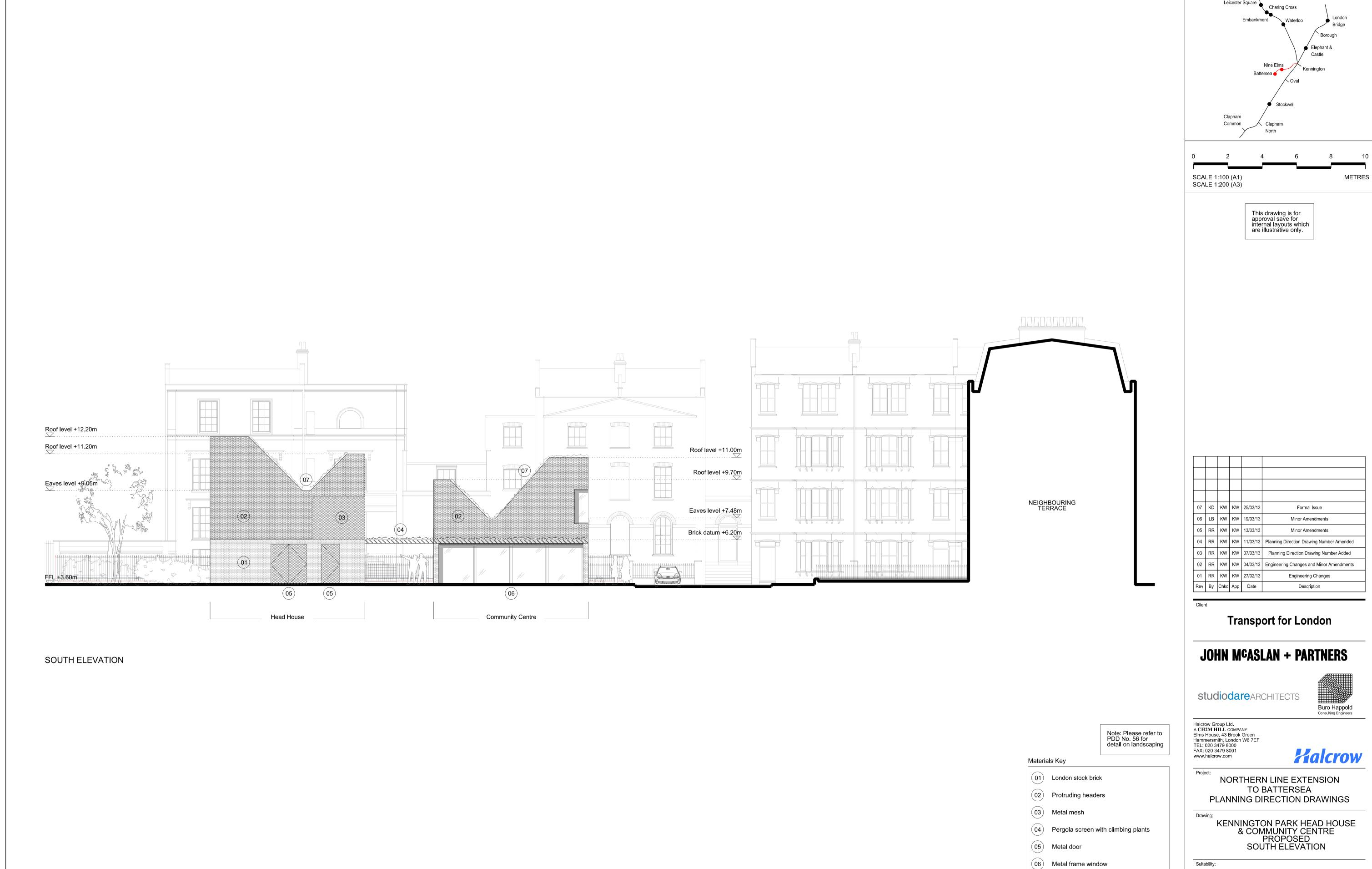
Drawing file path & name
User and Plot Date







Drawing file path & name-User and Plot Date :



Drawing file path & name : -

Revision:

S4

Drawn by: WS

Approved by: HA

Drawing No.:

Drawing Scale: 1:100 @ A1 or 1:200 @ A3

1453-KP-F000-E-01

07) Biodiverse sedum roof

08 Lattice Brick

PLANNING DIRECTION DRAWING NUMBER 52

FORMAL ISSUE TO CLIENT

Date: 19/02/13

Date: 19/02/13

Date: 19/02/13

Location Plan



This drawing is for approval save for internal layouts which are illustrative only.

08	LB	KW	KW	25/03/13	Formal Issue
07	LB	KW	KW	21/03/13	Minor Amendments
06	LB	KW	KW	19/03/13	Minor Amendments
05	RR	KW	KW	13/03/13	Minor Amendments
04	RR	KW	KW	11/03/13	Planning Direction Drawing Number Amended
03	RR	KW	KW	07/03/13	Planning Direction Drawing Number Added
02	RR	KW	KW	04/03/13	Engineering Changes and Minor Amendments
01	RR	KW	KW	27/02/13	Engineering Changes
Rev	Ву	Chkd	Арр	Date	Description

**Transport for London** 

#### JOHN MCASLAN + PARTNERS

**studiodare**ARCHITECTS



**METRES** 

Halcrow Group Ltd.
A CH2M HILL COMPANY
Elms House, 43 Brook Green
Hammersmith, London W6 7EF
TEL: 020 3479 8000
FAX: 020 3479 8001
www.halcrow.com

# **Halcrow**

NORTHERN LINE EXTENSION TO BATTERSEA PLANNING DIRECTION DRAWINGS

KENNINGTON PARK HEAD HOUSE & COMMUNITY CENTRE PROPOSED WEST ELEVATION

Suitability: <b>S4</b>	FORMA	AL IS	SSUE TO CLIENT
Drawn by:	WS	Date:	19/02/13
Checked by:	KW	Date:	19/02/13
Approved by:	НА	Date:	19/02/13

Drawing Scale: 1:100 @ A1 or 1:200 @ A3 Drawing No.:

1453-KP-F000-E-02

Revision:

PLANNING DIRECTION DRAWING NUMBER 53

02 Protruding headers

(06) Metal frame window

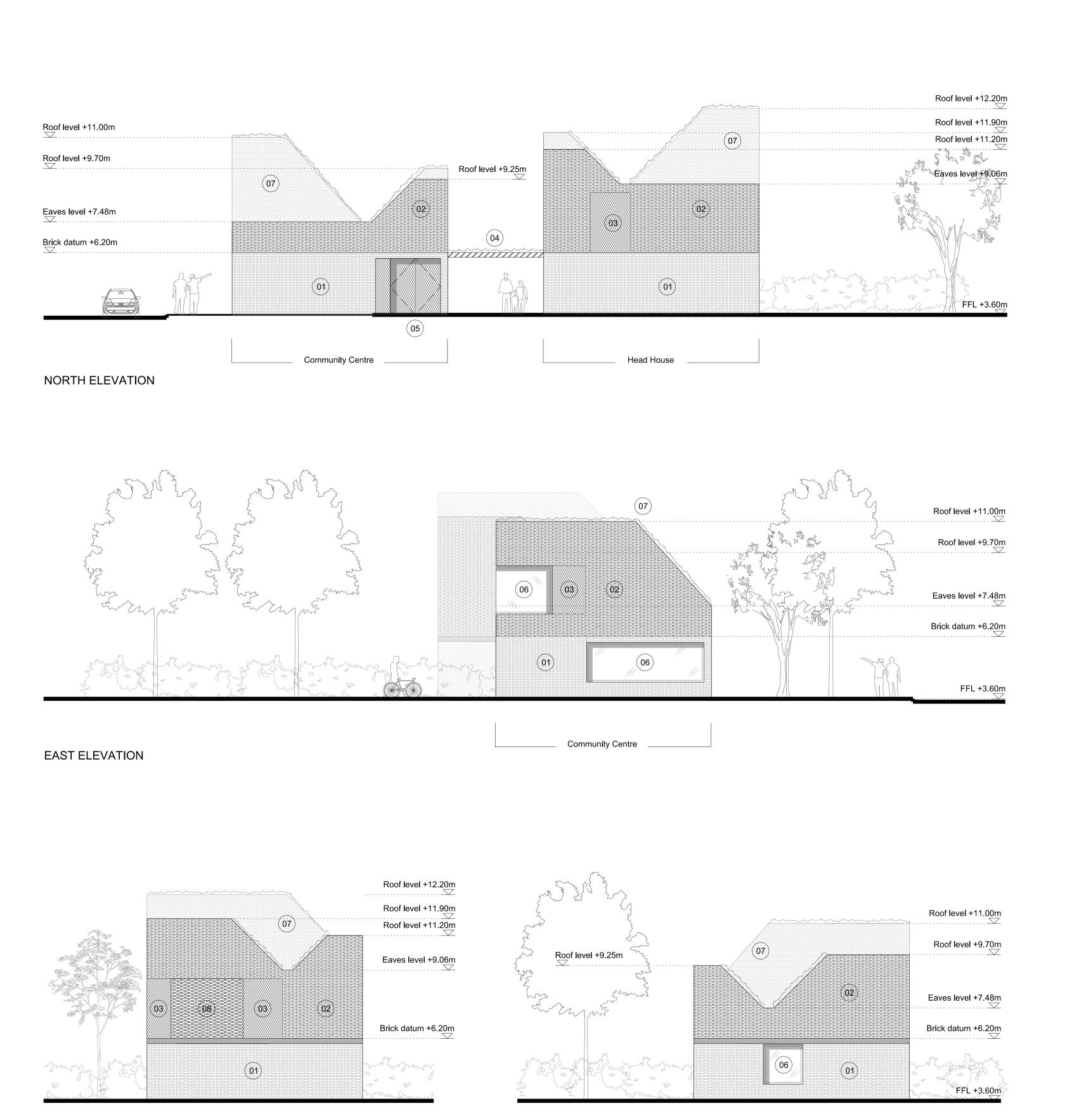
07) Biodiverse sedum roof

04) Pergola screen with climbing plants

03 Metal mesh

05) Metal door

08 Lattice Brick



Location Plan Castle Battersea 6

SCALE 1:100 (A1) SCALE 1:200 (A3) **METRES** 

This drawing is for approval save for internal layouts which are illustrative only.

07	KD	KW	KW	25/03/13	Formal Issue
06	LB	KW	KW	19/03/13	Minor Amendments
05	RR	KW	KW	13/03/13	Minor Amendments
04	RR	KW	KW	11/03/13	Planning Direction Drawing Number Amended
03	RR	KW	KW	07/03/13	Planning Direction Drawing Number Added
02	RR	KW	KW	04/03/13	Engineering Changes and Minor Amendments
01	RR	KW	KW	27/02/13	Engineering Changes
Rev	Ву	Chkd	Арр	Date	Description

**Transport for London** 

#### JOHN MCASLAN + PARTNERS

**studiodare**ARCHITECTS



Halcrow Group Ltd.
A CH2M HILL COMPANY
Elms House, 43 Brook Green
Hammersmith, London W6 7EF
TEL: 020 3479 8000
FAX: 020 3479 8001
www.halcrow.com

**Halcrow** 

Project NORTHERN LINE EXTENSION TO BATTERSEA PLANNING DIRECTION DRAWINGS

KENNINGTON PARK HEAD HOUSE & COMMUNITY CENTRE PROPOSED ELEVATIONS

Suitability:	FOR	MAL ISSUE TO CLIENT
Drawn by:	WS	Date: 19/02/13

1453-KP-F000-E-03

Date: 19/02/13 Date: 19/02/13 Approved by: HA Drawing Scale: 1:100 @ A1 or 1:200 @ A3 Drawing No.:

Note: Please refer to PDD No. 56 for detail on landscaping

PLANNING DIRECTION DRAWING NUMBER 54

Materials Key

(01) London stock brick

02 Protruding headers

(06) Metal frame window

07) Biodiverse sedum roof

04) Pergola screen with climbing plants

03 Metal mesh

05 Metal door

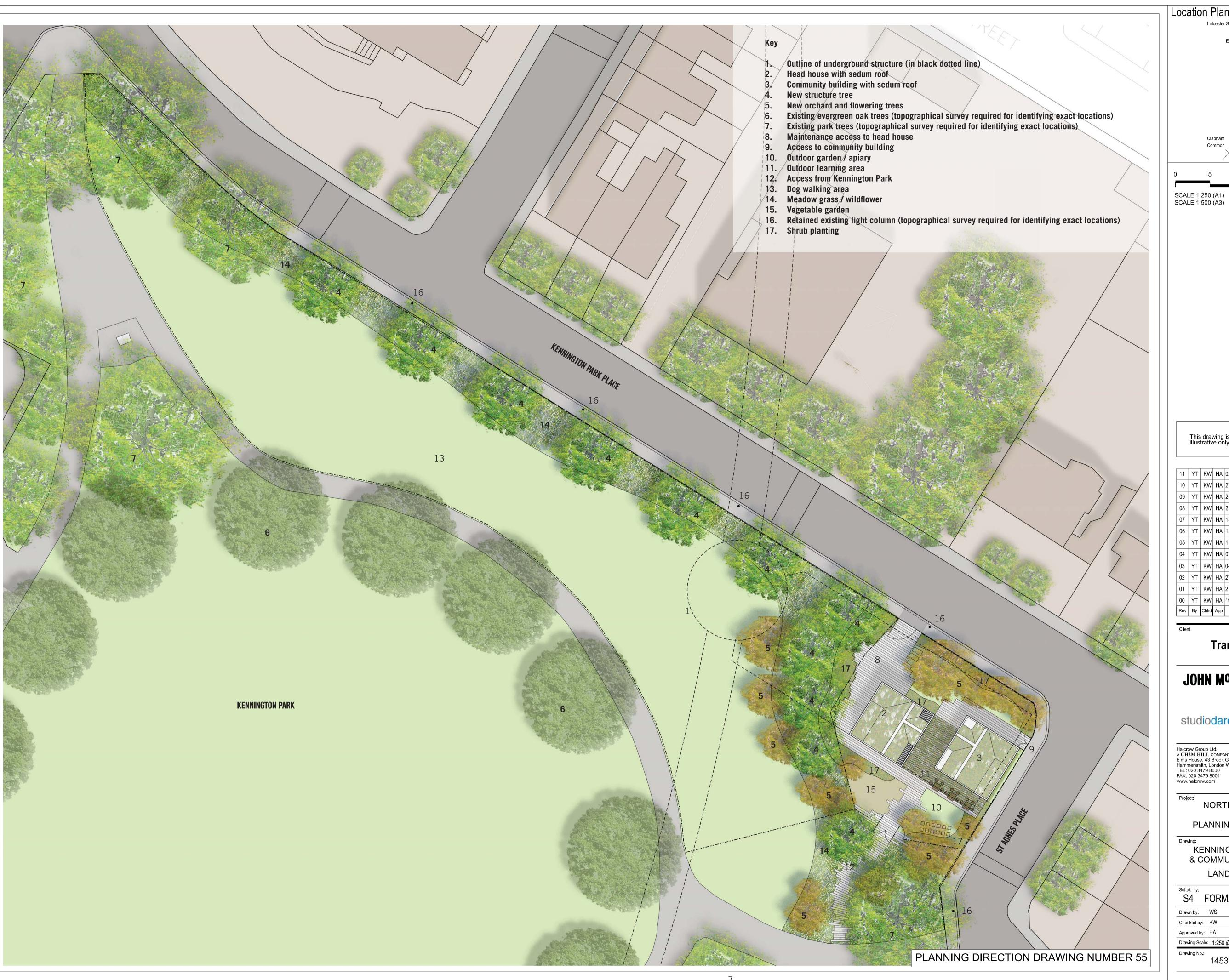
08 Lattice Brick

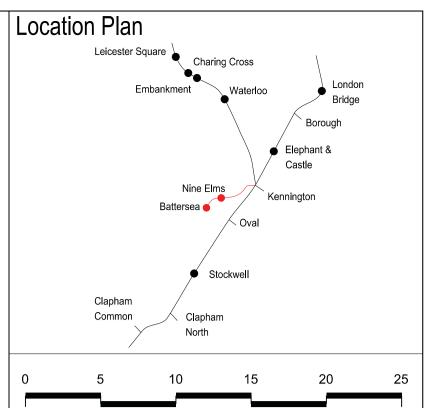
Community Centre

COMMUNITY CENTRE WEST ELEVATION

Revision: 07

HEAD HOUSE EAST ELEVATION





This drawing is illustrative only.



11	YT	KW	НА	02/04/13	Formal issue to client, minor amendments
10	YT	KW	НА	27/03/13	Formal issue to client
09	YT	KW	НА	25/03/13	Formal issue
80	YT	KW	НА	21/03/13	Minor Amendments
07	YT	KW	НА	18/03/13	Minor Amendments
06	ΥT	KW	НА	13/03/13	Minor Amendments
05	ΥT	KW	НА	11/03/13	Planning direction drawing number amend minor changes
04	YT	KW	НА	07/03/13	Planning direction drawing number added
03	YT	KW	НА	04/03/13	Engineering changes and minor amendme
02	YT	KW	НА	27/02/13	Draft
01	ΥT	KW	НА	21/02/13	Draft
00	YT	KW	HA	19/02/13	Draft
Rev	Ву	Chkd	Арр	Date	Description

**Transport for London** 

## JOHN MCASLAN + PARTNERS

**studiodare**ARCHITECTS



Halcrow Group Ltd.
A CH2M HILL COMPANY
Elms House, 43 Brook Green
Hammersmith, London W6 7EF
TEL: 020 3479 8000
FAX: 020 3479 8001
www.halcrow.com

**Halcrow** 

NORTHERN LINE EXTENSION TO BATTERSEA PLANNING DIRECTION DRAWINGS

KENNINGTON PARK HEAD HOUSE & COMMUNITY CENTRE PROPOSED LANDSCAPE MASTERPLAN

Suitability:	FORN	MAL ISS	SUE TO	) CLIE	NT	
Drawn by:	WS	Date:	19/02/13			
Checked by:	KW	Date:	19/02/13			
Approved by:	НА	Date:	19/02/13			
Drawing Scale	: 1:250	@ A1 or 1:5	00 @ A3			
Drawing No.:						Revision:

1453-KP-G710-P-00



Revision: